

Watershed Management

Water Quality

Floodplain Mapping

Regulatory Services

Flood Operations & Maintenance



630-407-6700 stormwatermgmt@dupageco.org

www.dupageco.org/swm

June 1, 2017

Illinois Environmental Protection Agency Water Pollution Control Compliance Assurance Section #19 1021 North Grand Avenue East Post Office Box 19276 Springfield, Illinois 62794-9276

Re: AFIR for NPDES Phase II MS4 General Stormwater Permit Year 14

Third Notice of Intent Year 1

Enclosed is the County of DuPage's Annual Facility Inspect Report (AFIR) for the National Pollutant Discharge Elimination System Phase II MS4 General Stormwater Permit ILR40 for permit year 14. This report includes activities that were undertaken and achieved for all of DuPage County. Thirty one municipalities and nine township highway districts have chosen to participate as cooperating permit holders in our countywide local qualifying effort for this permit program as requested by the IEPA Division of Water Pollution Control Permit Section to meet the six control measures of Public Education and Outreach, Public Participation/Involvement, Illicit Discharge Detection and Elimination, Construction Site Runoff Control, Post-Construction Runoff Control, and Pollution Prevention/Good Housekeeping for Municipal Operations.

The following list of county, municipalities, and township highway districts permit numbers are included as participating in the enclosed report of permit achievements for the 14<sup>th</sup> year of the permit term:

<u>Municipality</u>	ILR40 MS4 Permit #
DuPage County	0502
Village of Addison	0227
Village of Bartlett	0286
Village of Bensenville	0292
Village of Bloomingdale	0295
Village of Carol Stream	0308
City of Darien	0180
Village of Downers Grove	0183
City of Elmhurst	0187
Village of Glen Ellyn	0199
Village of Hinsdale	0355
Village of Lemont	0497
Village of Lombard	0378
City of Naperville	0396
City of Oakbrook Terrace	0232
Village of Roselle	0437
Village of Villa Park	0463



### Watershed Management

Water Quality

Floodplain Mapping

Regulatory Services

Flood Operations & Maintenance

# STORMWATER MANAGEMENT

 $630\text{-}407\text{-}6700\\ stormwatermgmt@dupageco.org$ 

www.dupageco.org/swm

City of Warrenville Village of Wayne City of West Chicago Village of Westmont City of Wheaton Village of Willowbrook Village of Woodridge	0274 0500 0466 0254 0470 0255 0480
Township Highway/Road Districts Addison Township Highway Department Bloomingdale Township Highway Department Lisle Township Highway Department Milton Township Highway Department Naperville Township Highway Department Wayne Township Highway Department Winfield Township Highway Department York Township Highway Department	0001 0013 0079 0086 0092 0149 0155 0159

The AFIRs of the municipalities that were not included in this first submittal, but may have already been sent out to IEPA individually, are:

Municipality	ILR 40 MS4 Permit #
Village of Clarendon Hills	0175
Village of Glendale Heights	0342
Village of Hanover Park	0347
Village of Itasca	0360
Village of Lisle	0376
Village of Oak Brook	0407
Village of Winfield	0474
Village of Wood Dale	0478
Township Highway/Road Districts	
Downers Grove Township Highway Department	0040

If you have any questions about the information contained within the attached annual report submittal, please call (630) 407-6720.

Regards,

Anthony J. Charlton

Director

DuPage County Stormwater Management

Charte





# Illinois Environmental Protection Agency

Bureau of Water • 1021 N. Grand Avenue E. • P.O. Box 19276 • Springfield • Illinois • 62794-9276

### **Division of Water Pollution Control** ANNUAL FACILITY INSPECTION REPORT

for NPDES Permit for Storm Water Discharges from Separate Storm Sewer Systems (MS4)

This fillable form may be completed online, a copy saved locally, printed and signed before it is submitted to the Compliance Assurance Section at the above address. Complete each section of this report.

Report Period: From March, 2016 To March,	2017 Permit No. ILR40 400502					
MS4 OPERATOR INFORMATION: (As it appears on the	e current permit)					
Name: DuPage County	Mailing Address 1: 421 N. County Farm Rd.					
Mailing Address 2:	County: DuPage					
City: Wheaton State:	IL Zip: 60187 Telephone: (630) 407-6700					
Contact Person: Anthony J. Chariton Email Address: Chariton@dupageco.org Person responsible for Annual Report)						
Name(s) of governmental entity(ies) in which MS4 is loc	ated: (As it appears on the current permit)					
Unincorporated DuPage County						
THE FOLLOWING ITEMS MUST BE ADDRESSED.						
<ul> <li>A. Changes to best management practices (check appropria regarding change(s) to BMP and measurable goals.)</li> </ul>	ate BMP change(s) and attach information					
Public Education and Outreach	. Construction Site Runoff Control					
2. Public Participation/Involvement 5	. Post-Construction Runoff Control					
3. Illicit Discharge Detection & Elimination   6	. Pollution Prevention/Good Housekeeping					
MEP, and your identified measurable goals for each of the	he statutory goal of reducing the discharge of pollutants to the e minimum control measures.					
C. Attach results of information collected and analyzed, incl	uding monitoring data, if any during the reporting period.					
<ul> <li>D. Attach a summary of the storm water activities you plan implementation schedule.)</li> </ul>						
E. Attach notice that you are relying on another governmen	t entity to satisfy some of your permit obligations (if applicable).					
F. Attach a list of construction projects that your entity has p	paid for during the reporting period.					
Any person who knowingly makes a false, fictitious, or fraudocommits a Class 4 felony. A second or subsequent offense a	llent material statement, orally or in writing, to the Illinois EPA fter conviction is a Class 3 felony. (415 ILCS 5/44(h))					
Owner Signature:	Date:					
Anthony J. Charlton	Director, Stormwater Management					
Printed Name:	Title:					
1 Illies Fishier						

EMAIL COMPLETED FORM TO: epa.ms4annualinsp@illinois.gov

or Mail to: ILLINOIS ENVIRONMENTAL PROTECTION AGENCY

WATER POLLUTION CONTROL **COMPLIANCE ASSURANCE SECTION #19** 

1021 NORTH GRAND AVENUE EAST POST OFFICE BOX 19276

SPRINGFIELD, ILLINOIS 62794-9276

IL 532 2585

# DUPAGE COUNTY NPDES PERMIT # ILR400502 SECTION A

No changes were made to Best Management Practices during the reporting year from the County of DuPage 2016 Notice of Intent, Permit No. ILR40 0502 dated May 16, 2016

# DUPAGE COUNTY NPDES PERMIT # ILR400502 SECTION B

### Section A:

### **Public Education and Outreach**

### A1. Distribution of Paper Material

#### Goal:

Develop and distribute both paper and electronic material regarding the control of pollutants from seasonal sources and activities.

### Milestone (Year 1):

Develop or update 1 brochure or packet.

#### Status:

During the reporting year, DuPage County Stormwater staff created or updated the following educational materials:

#### **Brochures**

- Pet Waste
- Rain Barrel Benefits
- Sustainable Lawn Care
- Springing Into Summer
- Falling Into Winter
- Know Your Watershed: Back to Basics

#### **Booklets**

Homeowners' Guide to Preventing & Repairing Flood Damage

These and other educational materials are distributed at events, at the DuPage County offices, are shared with municipalities and townships for distribution, and are available on our website:

https://www.dupageco.org/EDP/Stormwater\_Management/1163/

#### DUPAGE COUNTY NPDES PERMIT # ILR400502

#### **A2. Speaking Engagement**

#### Goal:

Engage interested parties through presentations detailing water quality trends for DuPage County waterways and highlighting practices that can reduce the transport of pollutants along with stormwater into those same waterways.

### Milestone (Year 1):

Conduct 5 presentations.

#### Status:

DuPage County Stormwater staff presents at and hosts educational workshops and conferences throughout the county to educate the public as well as professionals about water quality trends and issues. Workshops are held in every major watershed at least twice per year. Some of these workshops are open to all members of the public, while others are specific training for stormwater professionals. The following presentations were made by DuPage County Stormwater staff during the reporting year:

			# of		
Event	Date	Location	Attendees	NPDES Category	Involvement
Downers Grove	1-				
HS Quarry Tour	Mar-				Host,
	16	Elmhurst	40	Education & Outreach	Speaker
	8-				
Salt Creek	Mar-				Host,
Workshop	16	Addison	40	Education & Outreach	Speaker
DuPage					
Communicator	8-Apr-				
Meeting	16	Addison	25	Education & Outreach	Speaker
	12-			Pollution	
	Apr-			Prevention/Good	
NPDES training	16	Wheaton	20	Housekeeping	Speaker
	13-				
	Apr-	Downers			Host,
EBDR Workshop	16	Grove	45	Education & Outreach	Speaker
	28-				
	Apr-				Host,
WBDR Tour	16	Multiple	40	Education & Outreach	Speaker

1		 		I	1	
	5-					
St. Joseph Creek	May-			Public	Host,	
Steering Cmte	16	Wheaton	20	20 Involvement/Participation		
	10					
	12-		D. 11:			
Adopt-a-Stream	May-	N			Host,	
Spring Kickoff	16	Naperville	15	Involvement/Participation	Speaker	
St. Joan of Arc	18-					
Water Quality	May-				Sponsor,	
Flag	16	Lisle	100	Education & Outreach	Speaker	
1128						
Roy DeShane	20-					
Water Quality	May-	Carol			Sponsor,	
Flag	16	Stream	100	Education & Outreach	Speaker	
\\\\hata	20					
Wheaton Christian Water	20-				Sponsor	
Quality Flag	May- 16	Wheaton	100	Education & Outreach	Sponsor, Speaker	
Quality Flag	10	vvneaton	100	Education & Outreach	<u> эреакег</u>	
	25-					
Glendale Water	May-	Glendale			Sponsor,	
Quality Flag	16	Heights	100	Education & Outreach	Speaker	
				- 11		
Watershed	25-			Pollution		
Partnership	May-			Prevention/Good	Host,	
Event	16	Wood Dale	50	Housekeeping	Speaker	
	13-					
Living Waters	Jun-				Host,	
Quarry Tour	16	Elmhurst	20	Education & Outreach	Speaker	
Living Waters					,	
Teacher	15-					
Education-	Jun-	West				
Wetlands	16	Chicago	20	Education & Outreach	Speaker	
Wheaton Library	20-					
Water Quality	Jun-				Sponsor, Speaker	
Flag	16	Wheaton	20	20 Education & Outreach		
APA Building	23-			Pollution		
Climate	Jun-			Prevention/Good		
Resilience	16	Chicago	50	Housekeeping	Speaker	
1.comerice	10	Cilicuso	30	Помоскосрий	Speaker	
	27-					
St. Joseph Creek	Jun-			Public	Host,	
Steering Cmte	16	Wheaton	20	Involvement/Participation	Speaker	

ı		DUPAGE COU	י אויז וארטבט ו	PERIVITI # ILR400502	į
Bakken Crude					
Oil Workshop	30-			Pollution	
and Tabletop	Aug-			Prevention/Good	Sponsor,
Exercise	16	Elmhurst	150	Housekeeping	Speaker
					·
	15-				
Resiliency Lunch	Sep-				
& Learn	16	Oak Park	50	Education & Outreach	Speaker
Chloride					
Reduction					
Workshop for	22-			Pollution	
Private	Sep-			Prevention/Good	Sponsor,
Operations	16	Wheaton	150	Housekeeping	Speaker
Chloride				1 0	'
Reduction					
Workshop for	27-			Pollution	
Public	Sep-			Prevention/Good	Sponsor,
Operations	16	Wheaton	200	Housekeeping	Speaker
West Branch	10	VVIICACOII	200	Поизексеринд	эрсаксі
DuPage River					
Watershed					
Green	5-Oct-				Host,
		Nonorvillo	40	Education & Outroach	*
Workshop  East Branch	16	Naperville	40	Education & Outreach	Speaker
DuPage River	4.6				
Watershed	16-				1
Green	Nov-	Downers	4.0		Host,
Workshop	16	Grove	40	Education & Outreach	Speaker
Museum of					
Science and	9-				
Industry STEM	Dec-				
Workshop	16	Chicago	100	Education & Outreach	Speaker
Salt Creek					
Watershed	26-				
Green	Oct-				Host,
Workshop	17	Addison	40	Education & Outreach	Speaker
	9-10-				
IAFSM	Mar-				
Conference	16	Tinley Park	560	Education & Outreach	Speaker(s)
	Feb. 1				
II CA : I - I	- Feb.	Calaan			C I
ILCA i-Landscape	3	Schaumburg		Education & Outreach	Speaker

#### DUPAGE COUNTY NPDES PERMIT # ILR400502

#### A3. Public Service Announcement

#### Goal:

Disburse press releases, public service announcements, and messages through social media to residents of the entirety of DuPage County. These messages detail water quality trends for DuPage County waterways and highlight practices that can reduce the transport of pollutants along with stormwater into those same waterways.

### Milestone (Year 1):

Broadcast 8 messages detailing water quality trends.

#### **Status:**

During the reporting year, DuPage County Stormwater staff disbursed information on water quality trends, largely though social media.

- Monthly Newsletter with approx. 4,000 subscribers <a href="http://www.dupageco.org/stormwater/news.aspx">http://www.dupageco.org/stormwater/news.aspx</a>
- Facebook, Twitter & Instagram with more than 400 followers
   <u>www.twitter.com/lovebluedupage</u>
   <u>www.facebook.com/lovebluedupage</u>
   www.instagram.com/lovebluedupage
- YouTube with nearly 20 outreach/training videos with more than 5,000 combined views https://www.youtube.com/user/lovebluelivegreen

#### DUPAGE COUNTY NPDES PERMIT # ILR400502

### **A4.** Community Event

#### Goal:

Present, through booths, workshops, or presentations water quality issues to members of the community. Presentations detail water quality trends for DuPage County waterways and highlighting practices that can reduce the transport of pollutants along with stormwater into those same waterways.

### Milestone (Year 1):

Host or attend 2 events to educate the public on water quality trends.

#### **Status:**

DuPage County Stormwater staff attends, presents at, and hosts events throughout the county to educate the public about water quality trends and issues. Many of these events are open to all members of the public. During the reporting year, DuPage County Stormwater staff hosted and attended the following events:

### Events hosted /attended/ presented at by DuPage County staff

Frank	Data	Lagation	# of		las salva ara ara
Event	Date	Location	Attendees	NPDES Category	Involvement
	16-			Pollution	
MS4 Audit	Mar-			Prevention/Good	
Webinar	16	Wheaton	40	Housekeeping	Host
	2.4				
	24-				
RainReady	Mar-	Nanamilla	70	Education Q Outrocal	Heat
Seminar	16	Naperville	70	Education & Outreach	Host
Municipal					
Engineers					
Discussion	5-Apr-				
Group	16	Wheaton	37	Education & Outreach	Host
Sustainable	5-Apr-				
	16	Wheaton	Education & Outroach		Host
Design Challenge	10	vviieaton	200 Education & Outreach		позі
Elmhurst STEM	13-				
Quarry Tour	Apr-16	Elmhurst	6	Education & Outreach	Host

I			I	1	1
York HS Quarry	26-				
Tour	Apr-16	Elmhurst	40	Host	
Municipal	710110	Ellillaise	10	Education & Outreach	11030
Engineers	5-				
Discussion	May-				
Group	16	Wheaton	37	Education & Outreach	Host
Огоир	10	Wilcaton	37	Eddedion & Odireden	11030
	18-			Pollution	
NPDES Technical	May-			Prevention/Good	
Seminar	16	Wheaton	75	Housekeeping	Host
	19-				
	May-			Public .	
Rain Barrel Event	16	Wheaton	500	Involvement/Participation	Host
	20-				
Downers Grove	May-	Downers			
PW Open House	16	Grove	100	Education & Outreach	Booth
Municipal	10	GIOVE	100	Education & Odtreach	BOOTH
Engineers					
Discussion	9-Jun-				
Group	16	Wheaton	41	Education & Outreach	Host
Стоир	10	Wilcaton	74	Education & Odireden	11030
	25-	Downers			
GroveFest	Jun-16	Grove	1000	Education & Outreach	Booth
Municipal					
Engineers					
Discussion	4-Aug-				
Group	16	Wheaton	42	Education & Outreach	Host
	5-Jul-				
Summerdaze	16	Warrenville	75	Education & Outreach	Booth
Cantigny Dog	6-Jul-				
Days	16	Winfield	100	Education & Outreach	Booth
Days	10	vviiiilCiG	100	Egacation & Outreach	200011
	11-Jul-				
Cruzin' Nights	16	Westmont	110	Education & Outreach	Booth
DuPage Senior	14-		200		
Fair	Sep-16	Wheaton	200	Education & Outreach	Booth

		DOI AGE COO	INTERNITOR	FLINIVITI # ILIN400302	
Municipal					
Engineers					
Discussion	6-Oct-				
Group	16	Wheaton	43	Education & Outreach	Host
Стоир	10	Wileaton	13	Eddedion & Odireden	11030
Retrofitting					
Revisited	12-				
Webinar	Oct-16	Wheaton	20	Education & Outreach	Host
Municipal	000-10	Wileaton	20	Ludcation & Odtreach	11030
· ·					
Engineers	2.11				
Discussion	3-Nov-				1
Group	16	Wheaton	39	Education & Outreach	Host
Downers Grove					
North HS Quarry	8-Nov-				
Tour	16	Elmhurst	50	Education & Outreach	Host
Green					
Infrastructure					
Design &					
Maintenance for	30-			Pollution	
MS4	Nov-			Prevention/Good	
Communities	16	Addison	200	Housekeeping	Host
	10	Addison	200	Housekeeping	11031
Municipal					
Engineers	0.5				
Discussion	8-Dec-				
Group	16	Wheaton	42	Education & Outreach	Host
Davida and Charles					
Downers Grove	0.0				
South HS Quarry	8-Dec-				
Tour	16	Elmhurst	50	Education & Outreach	Host
Environmental	19-				
Summit	Jan-17	Naperville	300	Education & Outreach	Booth
Municipal					
Engineers					
Discussion	9-Feb-				
Group	17	Wheaton	41	Education & Outreach	Host
Green					
Infrastructure &					
Grants	28-				
Symposium	Feb-17	Wheaton	100	Education & Outreach	Host
Symposium	160-17	vviicatuli	100	Luucation & Outledell	11031
Beyond the	13-14-				Sponsor,
Basics Seminar		Woodridge	500	Education & Outreach	Booth
Dayica agiiiiigi	Sep-16	vvoodriage	300	Education & Outreach	וווטטם

### DUPAGE COUNTY NPDES PERMIT # ILR400502

IWEER Wetland				
Deliniation	18-21-			
Training	Jul-16	50	Education & Outreach	Host
Wetland Plant	27-30-			
Identificiation	Sep-16	50	Education & Outreach	Host

<sup>\*</sup>The Green Infrastructure Design & Maintenance for MS4 Communities workshop was also recorded. Video links were provided to attendees to chare with employees and colleagues who were not able to attend in person as well as new and seasonal employees upon hire.

### <u>Events hosted/ attended by S.C.A.R.C.E. - supported by DuPage County:</u>

Event (key at bottom)	Date	Location	# of Attendees	NPDES Category (key at bottom)	Involveme nt
Girl Scout Service Unit Meeting, WSM,					
Program Opportunities, SWM, Q&Q	7-Mar-16	Elmhurst	16	COM	Girl Scouts
Q&Q, RB, NP,SWM,					Brookdale Senior
BMP LP, RB, Q&Q, Rx	8-Mar-16 8-Mar-16	Lisle Glen Ellyn	50 14	COM	Living Cub Scouts
Green Audit - GC, RB, NP, BMP	10-Mar-16	Wheaton	5	COM	St. Matthew' s Church
Green Audit	11-Mar-16	Naperville	14	COM	Naperville Public Library
WSM	14-Mar-16	Wheaton	7	GOV	Wheaton Park District
LP, RB, Q&Q, Rx	15-Mar-16	Lisle	40	СОМ	Morton Arboretu m
Water Quality Flag, Lead - Free Hoses	16-Mar-16	Wheaton	17	СОМ	Girl Scouts

Water Quality Flag, Leak Detection Tablets	16-Mar-16	Clan Ellun	15	COM	Cub Scouts
Leak Detection Tablets		Glen Ellyn	15	COIVI	
	17-Mar-16	Downers	2.0	0014	Cub
LP, RB, Q&Q, Rx		Grove	38	COM	Scouts
RB, NP, PP, SWM,					
BMP, Rx, Q&Q, Phos.,	18-Mar-16				Brownie
GC, LP, AB		Wheaton	14	COM	Scouts
WSM, RB, NP, PP, GB,					South
SWM, BMP, Q&Q, GR,	19-Mar-16				Minster
Rx, LP		Glen Ellyn	18	COM	Church
					Glen Ellyn
	21-Mar-16				Public
LP, RB, Q&Q, Rx		Glen Ellyn	923	COM	Library
RB, PP, NP, GB, SWM,		<i>'</i>			,
BMP, Q&Q, Rx, GC, LP,	22-Mar-16				Girl
AB, Phos.	22 Widi 10	Wheaton	9	COM	Scouts
WSM, RB, NP, PP, GB,		VVIICATOII	,	COIVI	Wheaton
	22 Mar 10				Public
SWM, BMP, Q&Q, GR,	23-Mar-16	\ \ \ \ \ \ \ \ \ \ \ \ \ \ \ \ \ \ \	Г 4	601/	
Rx, LP, AB		Wheaton	54	GOV	Library
					Wheaton
	24-Mar-16				Public
Rx, RB, NP, SWM, BMP		Wheaton	15	GOV	Library
	24-Mar-16				Wyndem
LP, RB, Q&Q, Rx	24-IVIAI-10	Wheaton	21	COM	ere
	28-Mar-16				Boy
WSM Loan	28-IVId1-10	Naperville	12	COM	Scouts
	20.1416	Oak			Girl
Rx, GC	29-Mar-16	Brook	15	COM	Scouts
LP, AB, Rx, Beet-55,					
Q&Q, GC, NP, RB, PP,					
GB, SWM, BMP, GR,					
Phos, ER, Local	31-Mar-16				
Flooding, Cooking Oil					Marian
Recycling		Glen Ellyn	21	COM	Park
LP, AB, Rx, Beet-55,		GIEIT LIIYII	<u> </u>	COIVI	I alk
Q&Q, GC, NP, RB, PP,					
GB, SWM, BMP, GR,	1-Apr-16				
Phos, ER, Local	,				
Flooding, Cooking Oil					College of
Recycling		Glen Ellyn	25	COL	DuPage
					1st
	10-Apr-16				United
	10-4hi-10	Downers			Methodis
WSM		Grove	70	COM	t Church
RB, NP, PP, SWM,	11 / 10				
BMP, Rx	11-Apr-16	Wheaton	35	COM	Marianjoy
· · · · · · · · · · · · · · · · · · ·			l		

	11 Apr 10				Girl
LP, RB, Q&Q, Rx	11-Apr-16	Elmhurst	15	COM	Scouts
RB, Leak Tablets, Rain					Wheaton
Gauges, BMP, NP,	12-Apr-16				Public
SWM, Q&Q		Wheaton	26	GOV	Library
	13-Apr-16				Kiwanis
Rx, Lead-Free Hoses		Villa Park	18	COM	Club
LP, RB, Q&Q, Rx	13-Apr-16		13	COM	Scouts
					Havi
	15-Apr-16	Downers			Global
WSM		Grove	50	В	Solutions
					Peace
Green Audit, NP, RB,	15-Apr-16	Downers			Memorial
SWM, BMP		Grove	1	В	Manor
	15-Apr-16				Brownie
LP, RB, Q&Q, Rx	10 / 10. 10	Lombard	14	COM	Scout
	17-Apr-16				St. Paul
Rx,RB, BMP		Wheaton	27	COM	Lutheran
					Our
	18-Apr-16	01 511			Savior
Rx		Glen Ellyn	4	COM	Church
	18-Apr-16	OL FIL	2.6	0014	Girl
LP, RB, Q&Q, Rx	·	Glen Ellyn	26	COM	Scouts
	10 4 16	)			City of
Dy Motor Quality Flog	19-Apr-16	Woodridg	2	GOV	Woodridg
Rx, Water Quality Flag		е	3	GOV	e Roselle
	21-Apr-16				Garden
Rx, NP, RB, Phos.	21-Apr-10	Roselle	1	СОМ	Club
IX, IVF, IXD, FIIOS.		Noselle	Т	COIVI	Wheaton
	23-Apr-16				Park
WSM	23 / (р) 10	Wheaton	350	COM	District
		***********			Peace
	25-Apr-16	Downers			Memorial
Rx, Q&Q		Grove	24	СОМ	Manor
,					Peace
	25-Apr-16	Downers			Memorial
Staff Training	·	Grove	6	В	Manor
					Wheaton
Green Team Meeting,	27-Apr-16				Park
NP, Lead - Free Hoses		Wheaton	13	GOV	District
	27 Apr 10			COL/	College of
WSM Training	27-Apr-16	Glen Ellyn	12	COM	DuPage
					Wheaton
	29-Apr-16				Public
RB, Lead - Free Hoses		Wheaton	1	GOV	Library

NP, BMP, Native Plant Sale	30-Apr-16	Wheaton	50	GOV	City of Wheaton
WSM	30-Apr-16	Glen Ellyn	1,000	COL / COM	College of DuPage
Get Your Garden Growing Green	9-May-16	Glen Ellyn	300	COM	SCARCE
RB, NP, SWM, BMP	14-May-16	Elmhurst	8	СОМ	Daughter s of The American Revolutio n
WSM	16-May-16	Schaumb urg	5602	СОМ	Schaumb urg Public Library
LP, RB, Q&Q, Rx	18-May-16	Elmhurst	21	COM	Brownies
	20-May-16	West Chicago	2	GOV	West Chicago Family Center
WSM, NP, PP, RB, LP, SWM, BMP, GR, Rx	20-May-16	Downers Grove	60	COM	Downers Grove Public Works Open House
WSM - Blooming Fest	23-May-16	West Chicago	730	COM	City of West Chicago
Cooking Oil Recycling, BMP	23-May-16	Bensenvill e	2	GOV	City of Bensenvill e
WSM	31-May-16	Westmon t	5	СОМ	Forest Preserve District of DuPage County
RB, NP, SWM, BMP, Rx, Q&Q, WSM	1-Jun-16	Woodridg e	1	COM	Miller E.S.
RB, Q&Q, BMP	2-Jun-16	West Chicago	1	сом	Girl Scouts of America
Q&Q	4-Jun-16	Wheaton	75	GOV	Healthy West Chicago
RB, Lead - Free Hoses, BMP	7-Jun-16	Lombard	23	СОМ	City of Wheaton

	DOFAGE COO	INTT INPUES PI	LIXIVIII # ILIX	400302	
	11-Jun-16				Prairie Food Co -
WSM	TI-Juli-10	Aurora	200	GOV	Op
***************************************		DuPage	200		
NP	20-Jun-16	County	2	GOV	SCARCE
Q&Q	21-Jun-16	Darien	135	COM	Lace E.S.
WSM - RB, NP, PP, GR,		Burren	100		2466 2.5.
SWM, BMP, Rx, Q&Q,	11-Jul-16				
LP		Naperville	142	СОМ	SCARCE
		·			North
Rx, NP, PP, RB, SWM,	12-Jul-16				Central
BMP, Q&Q, GC, LP, AB		Naperville	7	COM	College
RB, NP, PP, SWM,					Holistic
BMP, Q&Q, Rx, GC, LP,	15-Jul-16				Moms
AB		Wheaton	27	GOV	Network
LP, AB, Rx, Beet-55,					
Q&Q, GC, NP, RB, PP,					
GB, SWM, BMP, GR,	18-Jul-16				
Phos, ER, Local	10 00. 10				Wheaton
Flooding, Cooking Oil					Park
Recycling		Glen Ellyn	23	COL	District
RB, NP, PP, SWM,	19-Jul-16	Wood	4.2		College of
BMP, Q&Q, GC, LP, AB		Dale	13	В	DuPage
Green Audit - NP, PP,	20 1 1.0	Clausau ala			FTC
SWM, BMP, Q&Q, BS, GC, LP	20-Jul-16	Clarendo n Hills	3	В	ETS - Lindgren
GC, LF		ППП	3	D	Village of
NP, RB, PP, SWM,	28-Jul-16	Clarendo			Clarendo
BMP, Q&Q, BS	20 301 10	n Hills	3	GOV	n Hills
51111) QQQ, 55		11111113			Village of
RB, NP, Q&Q, LP,	28-Jul-16				Clarendo
SWM, BMP		Roselle	33	COM	n Hills
					Trinity
WSM, NP, PP, SWM,	4-Aug-16	Blooming			Luther
BMP, Q&Q, GR, LP		dale	20	COM	Church
					Old Town
					Blooming
	5-Aug-16				dale
					Farmers
WSM Loan		Wheaton	1	GOV	Market
					DuPage
	5-Aug-16				County
CDC	Ü	14	4		Stormwat
SDC		Itasca	1	В	er
RB, Q&Q, Phos.,	10 10 10				Cosmic
Flooding, SWM, Water	10-Aug-16	Wheaton	26	COM	Montesso
Quality Flag		vvneaton	26	COIVI	ri

				1	1
Rx, GC, BMP, SWM,					
NP, Leak Detection	17-Aug-16	Wood			Eisenhow
Tablets		Dale	6	GOV	er Jr. High
					Wood
					Dale For
RB, NP, PP, GB, SWM,	23-Aug-16				A Greener
BMP, Q&Q, Phos, GC,					Tomorro
LP		Wheaton	33	GOV	w
					Wheaton
	23-Aug-16				Park
WSM, GR, LP, Rx	20 7 10 10	Villa Park	38	COM	District
					Villa Park
	24-Aug-16				Garden
Rx, AB, Q&Q, LP, NP	24 / Nag 10	Lombard	23	COM	Club
IX, Ab, QQQ, LF, IVF		Lombard	23	COIVI	College
I.D. A.D. Dl D	26 A 16				Preparato
LP, AB, Phos., Rx,	26-Aug-16				ry School
Q&Q, PP, NP, RB, GR,		D !!	20	601	of
SDC, SWM, BMP		Roselle	28	GOV	America
					Roselle
	27-Aug-16	Westmon			Public
RB, NP, SWM, BMP		t	18	COM	Library
RB, NP, PP, SWM,	30-Aug-16	Blooming			Liberty
BMP,GR, BS, GC, AB	30 / 10 10	dale	1	GOV	Park HOA
Water Quality Flag,					Blooming
WS, NP, RB, SWM,	9/10/2016				dale
BMP, HHW, Q&Q, RX,	3/10/2010				Public
COO		Wheaton	23	CE, CB	Library
					DuPage
					County
	9/13/2016				School
RXBox, Cooking Oil,					Nurse
HHW		Naperville	80	СВ	Network
Rx, GC, COO, Q&Q,	0/12/2016				Naperville
HHW, SDC, AB,	9/13/2016	Glen Ellyn	22	COL	Library
					Cosmic
	9/15/2016	Glendale			Montesso
COO, COW, HHW, RX	, ,	Heights	7	COM	ri
, , , , , , , , , , , , , , , , , , , ,					Pierce
	- ,				Downer
	9/16/2016				Elementa
RB, WS, LP		Glen Ellyn	1	COM	ry
, 110, 21		Cicii Liiyii		00.141	College of
					DuPage
	9/17/2016	Glendale			Environm
⊔⊔\\/ В∨		Heights	18	СВ	ental Club
HHW, Rx		Leights	19	CD	ental Club

1	DUPAGE COU		∟ı∖ı <b>v</b> ııı <del>π ı∟</del> ı\- I	1	1
HHW, RX, COO	9/18/2016	Wheaton	33	СОМ	Glenside Library
RB, NP, PP, GB, GR, COO, COW, RX, GC, AB,	9/20/2016	Blooming dale	38	COM	St. Matthew Church
LP, COO, COW, RX, Q&Q, GB, HHW, GR, NP, PP, NP	9/21/2016	Glen Ellyn	28	COL	West Chicago School District 33
BMP, SWM, Q&Q	9/22/2016	Naperville	43	BUS	College of DuPage
NP, GB, HHW, Q&Q, COO, GR, RX, GC, LP, RE, AB	9/22/2016	Glen Ellyn	16	COL	Naperville Sustainabi lity Committe e
RB, NP, PP, HHW, Q&Q, RX, COO, GC, LP	9/23/2016	Wheaton	38	COM	College of DuPage
RB, NP, PP, HHW, Q&Q, GR, BS, RX, COO, SDC, GC, LP, AB, ER	9/23/2016	Blooming dale	48	GOV	Wheaton Park District Staff
RB, NP, PP, HHW, Q&Q, GR, BS, RX< COO, GC, LP, RE	10/3/2016	Glen Ellyn	16	COL	Avery Coonley School
RB, HHW, LP	10/5/2016	Elmhurst	24	Υ	College of DuPage
Cooking Oil, RX, HHW,	10/5/2016	Glen Ellyn	18	СОМ	Visitation School Cub Scouts
NP, RX, HHW, COO, Q&Q, LP	10/6/2016	Glen Ellyn	26	СОМ	Franklin Middle School
NP, HHW, Q&Q, COO, COW, RB	10/6/2016	Carol Stream	34	СОМ	Hawthorn e Garden Club
HHW, RX, COO, Cooking Oil	10/12/2016	Glen Ellyn	55	В	College Preparato ry School of America
WSM, WAF, RX, LP, RB, PP, NP, BMP, RE, Q&Q, HHW, PHOS	10/23/2016	Wheaton	1000	CE	Peacock Middle School
COO, COW, COC, HHW, RX, COR	10/27/2016	Blooming dale	40	СВ	Mill Street

					Elementa
					ry
					Environm
					ental Club
					Old Town
Q&Q, RX, HHW,					Blooming
Cooking Oil, Storm					dale
Water Medallions,		Wood			Farmer's
C00	10/27/2016	Dale	16	GOV	Market
					Wood
NP, PP, BMP, HHW,					Dale City
Q&Q, LP	10/28/2016	Wheaton	182	GOV	Council
					School
					District 45
					Conservat
					ion
	/ . /				Committe
COR implementation	11/3/2016	Bartlett	1	GOV	е
RB, NP, PP, SWM,					Norton
HHW, Q&Q, GR, BS,					Creek
RX, COO, PHOS, NL,		\ \ \ / = =: l			School
WS, LP, BMP, COC,	11/4/2016	Warrenvil	700	CV	Earth
COR	11/4/2016	le	700	C, Y	Savers Hubble
COC, Pumpkin		DuPage			Middle
collection	11/5/2016	County	1400	CE	School
RB, NP, PP, SWM,	11/3/2010	County	1400	CL	3011001
HHW, Q&Q, GR, RX,					
COO, WS, LP, COR,					Benet
BMP, BS	11/9/2016	Lombard	12	В	Academy
NP, SWM, BMP, HHW,	, _,				
Q&Q, BS, RX, COO,					
PHOS, LP, AB, NL, COC,		Carol			Westin
COR	11/9/2016	Stream	26	GOV	Hotel
		West			
COR - expansion	11/10/2016	Chicago	1	GOV	WSDRA
					West
					Chicago
					Environm
					ental
RB, HHW, Q&Q, RX,					Commissi
COO, COW, LP	11/10/2016	Glen Ellyn	16	Υ	on
					St.
					Petronille'
	44/44/	ol -''			s Boy
Q&Q, Oil Spill activity	11/11/2016	Glen Ellyn	2	COM	Scouts

LILINA BY C	DUPAGE COU			1	1 1
HHW, RX, Compost:					01 511
backyard, worms,		Downers			Glen Ellyn
curbside;	11/12/2016	Grove	19	Υ	Library
					El Sierra
COR, Expanding to		DuPage			Elementa
more sites, events	11/14/2016	County	1	В	ry
					Green
COR - implementation	11/15/2016	Batavia	1	GOV	Grease
RB, WQF, RX, HHW,		West			Village of
COR	11/15/2016	Chicago	1	СОМ	Batavia
	11/10/2010	55485			People
COR, RX, HHW, COW,		West			Made
COO, COC, LP	11/16/2016	Chicago	1	COM	Visible
COO, COC, LF	11/10/2010	_	1	COIVI	
DV COD 1111/4/	11/22/2016	Oak	2.5	CD.	School
RX, COR, HHW	11/22/2016	Brook	25	СВ	District 44
PP, SWM, HHW, Q&Q,		Downers			Barnes &
GR, BS, COW, WS, LP	11/28/2016	Grove	12	Υ	Noble
RB, NP, PP, SWM,					Indian
BMP, HHW, Q&Q, GR,					Trail
RX, COO, COW, BS,					Elementa
PHOS, NL, ER, AB, RE,					ry Girl
LP, GC	11/30/2016	Glen Ellyn	15	COL	Scouts
1, 00	11/30/2010	GICIT EIIYIT	13	COL	College of
					DuPage
			1		_
			1		Environm
	10/1/0016			0.017	ental
ROE Institution Day	12/1/2016	Wheaton		GOV	Biology
					Host
					(Regional
			1		Office of
					Education
ROE STEM Event	12/1/2016	Lombard		GOV	)
					Host
					(Glen
			1		Ellyn
					Public
Rain Barrel	12/2/2016	Glen Ellyn		GOV	Library)
Tidini Barrior	12/2/2010	J.G.: L.iyii			Host
					(Hanover
Storm Drain			1		Park
Medallions, Water		Haneyer			Public
	12/2/2016	Hanover		COV	
Quality Flag	12/2/2016	Park		GOV	Works)
					Host (Cub
Rain barrel, quantity			13		Scout
and quality, litter					Pack 52
prevention	12/6/2016	Glen Ellyn		COM	Den 6)

			I		1
					Host
			1		(DuPage
WSM Loan	12/8/2016	Wheaton		GOV	County)
					Host
					(Wood
					Dale for a
			3		Greener
Cooking oil recycling,		Wood			Tomorro
stormdrain medallions	12/8/2016	Dale		GOV	w)
Rain barrel, quantity	12/0/2010	Baic			
and quality, litter			18		Host (Boy
prevention	12/10/2016	Wheaton		СОМ	Scouts)
prevention	12/10/2010	VVIICATOII		COIVI	Host
			0		(Windsor Park
F		C I	8		
Fertilizers, pesticides,	12/12/2016	Carol		6014	Retireme
water quality	12/12/2016	Stream		COM	nt Home)
					Host (Villa
			25		Park
Rx	12/13/2016	Villa Park		COM	Rotary)
					Host
					(Napervill
			2		е
					Township
Water Quality Flag	12/16/2016	Naperville		GOV	)
					Host
Sustainable Design			3		(DuPage
Planning Meeting	12/20/2016	Wheaton		GOV	County)
					Host (DPC
			2		Communi
		DuPage	3		ty
WSM Workshop	1/5/2017	County		COM	Leaders)
·			2		Host
SDC Planning Meeting	1/5/2017	Glen Ellyn	3	GOV	(SCARCE)
STEM, Next	. ,	,			
Generation Science					
Standards, Summer					
Water Workshop,			1		
Institute Day					Host
Workshop	1/6/2017	Glen Ellyn		GOV	(ROE)
**OfKSHOP	1,0,2017	OICH LIIYH		001	Host (DPC
					& DPC
					Health
SDC Planning Meeting	1/6/2017	Wheaton		GOV	
	1/0/201/	vviieatoli		UUV	Dept.)
NP, Quantity and		Duboss	_		Host (DPC
Quality, Cooking Oil	1/10/2017	DuPage	6	CONA	Residents
Recycling	1/10/2017	County		COM	)

Rain barrel, LP,         Quantity and Quality,         Rx, COO, COW, COR,         1/10/2017         Elmhurst         5         Host (Cub Scouts)           Cooking Oil, Rx         1/11/2017         Brook         GOV         Mangers)           Rx, Cooking Oil         1/11/2017         Glen Ellyn         COM         Kiwanis)           Rain barrel, LP,         Quantity and Quality,         Rx, COO, COW, COR,         15         Host (Girl Scouts)           Rx, COO, COW, COR, ER         1/17/2017         Lombard         COM         Scouts)           Quantity and Quality,         Rs, Rx, COO, COC,         COM,         DuPage           Quantity and Quality,         Rsouts)         COM,         DuPage           Quantity and Quality,         Rsouts)         Rain barrel, LP,         Quantity and Quality,         Naperville         GOV         County)           Rain barrel, LP,         Quantity and Quality,         Rsouts)         Host         (Colisy           ER         1/20/2017         Wheaton         COM         Scouts)           Rain barrel, NP, PP,         SWM, BMP, HHW,         QsQ         COM         COM           SwM, BMP, HHW,         QsQ         Collage         (College         of           COW, BS, PHOS, NL,         ER, AB, RE, LP,	Dain harral ID	DOPAGE COO			1	
Rx, COO, COW, COR, ER						
ER				5		11+ /Cl-
Cooking Oil, Rx  Looking Oil  Looking Ool  Looking Oil  Looking Oil  Looking Oil  Looking Oil  Looking Ool  Looking Oil  Looking Oil  Looking Oil  Looking Oil  Looking Ool  Looking Oil  Loo		1/10/2017			6014	•
Cooking Oil, Rx	ER	1/10/2017	Elmhurst		COM	· ·
Cooking Oil, Rx						
Cooking Oil, Rx  1/11/2017 Brook  GOV Mangers)  Host (Central DuPage Rx, Cooking Oil Rain barrel, LP, Quantity and Quality, Rx, COO, COW, COR, ER  1/17/2017 Lombard  COM Scouts)  Host (Girl COM Scouts)  Host (Conserva tion Foundation n & COM, DuPage GOV County)  Rain barrel, LP, Quantity and Quality, Rx, COO, COC, COR, WSM, SDC, LP, Er Rain barrel, LP, Quantity and Quality, Rx, COO, COW, COR, ER  1/20/2017 Wheaton  Rain barrel, NP, PP, SWM, BMP, HHW, Q&Q, GR, Rx, COC, COW, BS, PHOS, NL, ER, AB, RE, LP, GC  1/23/2017 Glen Ellyn  COL DuPage)  Host (College of COL DuPage)  Host (College of College) COL DuPage)  Host (College of College) COL DuPage)  Host (College of College) Corossing APT.				13		
Rx, Cooking Oil Rain barrel, LP, Quantity and Quality, Rx, COO, COW, COR, ER  1/17/2017  Lombard  15  Host (Central DuPage Kiwanis)  15  Host (Girl Scouts)  Host (Girl Scouts)  Host (Conservation Foundation N& COM Scouts)  COM, COM, DuPage County)  Rain barrel, LP, Quantity and Quality, Rx, COO, COC, COR, WSM, SDC, LP, Er  Quantity and Quality, Rx, COO, COW, COR, ER  1/20/2017  Naperville  19  Host (Conservation Foundation N& COM, County)  Host (Conservation Foundation N& County)  Host (Calify)  County)  Host (Calify)  Com Scouts)  Host (Calify)  Host (College of County)  Rain barrel, NP, PP, SWM, BMP, HHW, Q&Q, GR, Rx, COC, COW, BS, PHOS, NL, ER, AB, RE, LP, GC  1/23/2017  Glen Ellyn  COL  DuPage)  Host (College of County)  Wheaton  17  Carol  Host (Carol Stream Crossing APT.				13		· ·
Rx, Cooking Oil Rain barrel, LP, Quantity and Quality, Rx, COO, COW, COR, ER  1/17/2017 Lombard  225  Host (Girl Scouts)  Host (Conserva tion Foundation n & COM, DuPage County)  Rain barrel, LP, Quantity and Quality, BS, Rx, COO, COC, COR, WSM, SDC, LP, Er  1/19/2017 Naperville  Rain barrel, LP, Quantity and Quality, Rx, COO, COW, COR, ER  1/20/2017 Wheaton  Rain barrel, NP, PP, SWM, BMP, HHW, Q&Q, GR, Rx, COC, COW, BS, PHOS, NL, ER, AB, RE, LP, GC  1/23/2017 Glen Ellyn  1/27/2017 Glen Ellyn	Cooking Oil, Rx	1/11/2017	Brook		GOV	Mangers)
Rx, Cooking Oil Rain barrel, LP, Quantity and Quality, Rx, COO, COW, COR, ER  1/17/2017  Lombard  15  Host (Girl Scouts)  Host (Conserva tion Foundatio n & Scouts)  Rain barrel, LP, Quantity and Quality, Rx, COO, COW, COR, ER  1/19/2017  Rain barrel, LP, Quantity and Quality, Rx, COO, COW, COR, ER  1/19/2017  Rain barrel, LP, Quantity and Quality, Rx, COO, COW, COR, ER  1/20/2017  Wheaton  Roman barrel, NP, PP, SWM, BMP, HHW, Q&Q, GR, Rx, COC, COW, BS, PHOS, NL, ER, AB, RE, LP, GC  1/23/2017  Glen Ellyn  17  Carol  DuPage Kiwanis)  Lombard  COM Scouts)  Host (Conserva tion Foundatio n & COM, DuPage COM, DuPage COM, DuPage COM, COM, DuPage Com, COM, Com, Com, Com, Com, Com, Com, Com, Com						Host
Rx, Cooking Oil 1/11/2017 Glen Ellyn COM Kiwanis)  Rain barrel, LP, Quantity and Quality, Rx, COO, COW, COR, ER 1/17/2017 Lombard COM Scouts)  Host (Girl Scouts)  Host (Conserva tion Foundatio n & COM, DuPage COW, SDC, LP, Er 1/19/2017 Naperville GOV County)  Rain barrel, LP, Quantity and Quality, Rx, COO, COW, COR, ER 1/20/2017 Wheaton Post Com Scouts)  Rain barrel, NP, PP, SWM, BMP, HHW, Q&Q, GR, Rx, COC, COW, BS, PHOS, NL, ER, AB, RE, LP, GC 1/23/2017 Glen Ellyn COL DuPage)  WSM, PP, NP STEM 1/27/2017 Glen Ellyn COL DuPage)  WSM, PP, NP STEM 1/27/2017 Glen Ellyn COL DuPage)  Host (Carol Stream Crossing APT.				22		(Central
Rain barrel, LP, Quantity and Quality, Rx, COO, COW, COR, ER  1/17/2017  Lombard  225  Host (Girl Scouts)  Host (Conservation Foundation n & DuPage COM, SDC, LP, Er Rain barrel, LP, Quantity and Quality, Rx, COO, COW, COR, ER  1/20/2017  Rain barrel, NP, PP, SWM, BMP, HHW, Q&Q, GR, Rx, COC, COW, BS, PHOS, NL, ER, AB, RE, LP, GC  1/23/2017  Glen Ellyn  17  COL  Host (College of Our County)  Host (College of Our County)  COL  DuPage)  Host (College of Our County)  Host (College of Our County)  College of Our County)  All College of Our County  Host (College of Our County)  Carol  APT.				22		DuPage
Quantity and Quality, Rx, COO, COW, COR, ER  1/17/2017 Lombard  COM  COM  COM  Scouts)  Host (Girl Scouts)  Host (Conservation Foundation n & COM, DuPage COM, Scouts)  Rain barrel, LP, Quantity and Quality, Rx, COO, COW, COR, ER  Rain barrel, NP, PP, SWM, BMP, HHW, Q&Q, GR, Rx, COC, COW, BS, PHOS, NL, ER, AB, RE, LP, GC  WSM, PP, NP STEM  1/27/2017 Glen Ellyn  Carol  15  Host (Conservation Foundation n & COM  COM, DuPage COM, DuPage COM, DuPage COM, DuPage (Comty)  Host (College of DuPage)  Host (College of Stream Crossing APT.	Rx, Cooking Oil	1/11/2017	Glen Ellyn		COM	Kiwanis)
Rx, COO, COW, COR, ER 1/17/2017 Lombard COM Scouts)    Host (Girl Scouts)	Rain barrel, LP,					
RX, COO, COW, COR, ER  I 1/17/2017 Lombard COM Scouts)  Host (Griscouts)  Host (Conserva tion Foundatio n & COM, DuPage GOV County)  Rain barrel, LP, Quantity and Quality, Rx, COO, COW, COR, ER  Rain barrel, NP, PP, SWM, BMP, HHW, Q&Q, GR, Rx, COC, COW, BS, PHOS, NL, ER, AB, RE, LP, GC  WSM, PP, NP STEM  I 225  COM, DuPage GOV County)  Host (Carol  Host (Conserva tion Foundatio n & COM, DuPage GOV County)  Host (College of County)  Host (College of College O	Quantity and Quality,			1 -		
Quantity and Quality, BS, Rx, COO, COC, COR, WSM, SDC, LP, Er  Rain barrel, LP, Quantity and Quality, Rx, COO, COW, COR, ER  1/20/2017  Rain barrel, NP, PP, SWM, BMP, HHW, Q&Q, GR, Rx, COC, COW, BS, PHOS, NL, ER, AB, RE, LP, GC  1/23/2017  Glen Ellyn  1 Host (Com, DuPage)  Host (Daisy Scouts)  Host (College of DuPage)  Host (College of DuPage)  Host (Carol Stream Crossing APT.	Rx, COO, COW, COR,			15		Host (Girl
Quantity and Quality, BS, Rx, COO, COC, COR, WSM, SDC, LP, Er  Rain barrel, LP, Quantity and Quality, Rx, COO, COW, COR, ER  1/20/2017  Rain barrel, NP, PP, SWM, BMP, HHW, Q&Q, GR, Rx, COC, COW, BS, PHOS, NL, ER, AB, RE, LP, GC  1/23/2017  Glen Ellyn  1 Host (Com, DuPage)  Host (Daisy Scouts)  Host (College of DuPage)  Host (College of DuPage)  Host (Carol Stream Crossing APT.	ER	1/17/2017	Lombard		COM	Scouts)
tion Foundatio n & DuPage COM, SDC, LP, Er  Rain barrel, LP, Quantity and Quality, Rx, COO, COW, COR, ER  1/20/2017 Wheaton  Rain barrel, NP, PP, SWM, BMP, HHW, Q&Q, GR, Rx, COC, COW, BS, PHOS, NL, ER, AB, RE, LP, GC  WSM, PP, NP STEM  1/27/2017 Glen Ellyn  Tion Foundatio n & COM, DuPage County)  Host (Daisy COM Scouts)  A Host (College of DuPage)  Host (College of DuPage)  Host (College of DuPage)  Host (Carol Stream Crossing APT.						Host
tion Foundatio n & DuPage COM, SDC, LP, Er  Rain barrel, LP, Quantity and Quality, Rx, COO, COW, COR, ER  1/20/2017 Wheaton  Rain barrel, NP, PP, SWM, BMP, HHW, Q&Q, GR, Rx, COC, COW, BS, PHOS, NL, ER, AB, RE, LP, GC  WSM, PP, NP STEM  1/27/2017 Glen Ellyn  Tion Foundatio n & COM, DuPage County)  Host (Daisy COM Scouts)  A Host (College of DuPage)  Host (College of DuPage)  Host (College of DuPage)  Host (Carol Stream Crossing APT.						(Conserva
Quantity and Quality, BS, Rx, COO, COC, COR, WSM, SDC, LP, Er  Rain barrel, LP, Quantity and Quality, Rx, COO, COW, COR, ER  1/20/2017 Wheaton  Rain barrel, NP, PP, SWM, BMP, HHW, Q&Q, GR, Rx, COC, COW, BS, PHOS, NL, ER, AB, RE, LP, GC  WSM, PP, NP STEM  1/27/2017 Glen Ellyn  225  Foundatio n & COM, COM, DuPage County)  Host (Daisy COM Scouts)  Foundatio n & DuPage County)  Host (College of COL DuPage)  Host (College of COL DuPage)  Host (Carol Stream Crossing APT.						
Quantity and Quality, BS, Rx, COO, COC, COR, WSM, SDC, LP, Er  1/19/2017  Naperville  19  COM, COM, DuPage GOV  County)  Rain barrel, LP, Quantity and Quality, Rx, COO, COW, COR, ER  1/20/2017  Wheaton  COM  Scouts)  Rain barrel, NP, PP, SWM, BMP, HHW, Q&Q, GR, Rx, COC, COW, BS, PHOS, NL, ER, AB, RE, LP, GC  1/23/2017  Glen Ellyn  10  COL  DuPage)  Host (College of COL  DuPage)  Host (College of College of Stream Crossing APT.				225		
BS, Rx, COO, COC, COR, WSM, SDC, LP, Er 1/19/2017 Naperville GOV COM, DuPage GOV County)  Rain barrel, LP, Quantity and Quality, Rx, COO, COW, COR, ER 1/20/2017 Wheaton COM Scouts)  Rain barrel, NP, PP, SWM, BMP, HHW, Q&Q, GR, Rx, COC, COW, BS, PHOS, NL, ER, AB, RE, LP, GC 1/23/2017 Glen Ellyn COL DuPage)  WSM, PP, NP STEM 1/27/2017 Glen Ellyn COL DuPage)  WSM, PP, NP STEM 1/27/2017 Glen Ellyn COL DuPage)  Host (Carol Stream Crossing APT.	Quantity and Quality					
COR, WSM, SDC, LP, Er 1/19/2017 Naperville GOV County)  Rain barrel, LP, Quantity and Quality, Rx, COO, COW, COR, ER 1/20/2017 Wheaton COM Scouts)  Rain barrel, NP, PP, SWM, BMP, HHW, Q&Q, GR, Rx, COC, COW, BS, PHOS, NL, ER, AB, RE, LP, GC 1/23/2017 Glen Ellyn COL DuPage)  WSM, PP, NP STEM 1/27/2017 Glen Ellyn COL DuPage)  WSM, PP, NP STEM 1/27/2017 Glen Ellyn TOLL  TOLL  Host (College of COL DuPage)  Host (Carol Stream Crossing APT.					COM	
Rain barrel, LP, Quantity and Quality, Rx, COO, COW, COR, ER  1/20/2017 Wheaton  COM  COM  Scouts)  Rain barrel, NP, PP, SWM, BMP, HHW, Q&Q, GR, Rx, COC, COW, BS, PHOS, NL, ER, AB, RE, LP, GC  1/23/2017 Glen Ellyn  1  COL  DuPage)  Host (College of DuPage)  Host (Carol Stream Crossing APT.		1/19/2017	Naperville			_
Quantity and Quality, Rx, COO, COW, COR, ER  1/20/2017 Wheaton  COM  COM  Scouts)  Rain barrel, NP, PP, SWM, BMP, HHW, Q&Q, GR, Rx, COC, COW, BS, PHOS, NL, ER, AB, RE, LP, GC  1/23/2017 Glen Ellyn  COL  DuPage)  Host (College of Of DuPage)  WSM, PP, NP STEM  1/27/2017 Glen Ellyn  TOL  Host (Carol Stream Crossing APT.		1/13/2017	Napervine		001	Country
Rx, COO, COW, COR, ER  1/20/2017 Wheaton COM Scouts)  Rain barrel, NP, PP, SWM, BMP, HHW, Q&Q, GR, Rx, COC, COW, BS, PHOS, NL, ER, AB, RE, LP, GC  WSM, PP, NP STEM  1/27/2017 Glen Ellyn  1 COL DuPage)  Host (College of Of COL DuPage)  Host (College of COL DuPage)  Host (Carol Stream Crossing APT.	' '					Host
ER 1/20/2017 Wheaton COM Scouts)  Rain barrel, NP, PP, SWM, BMP, HHW, Q&Q, GR, Rx, COC, COW, BS, PHOS, NL, ER, AB, RE, LP, GC 1/23/2017 Glen Ellyn COL DuPage)  WSM, PP, NP STEM 1/27/2017 Glen Ellyn COL DuPage)  WSM, PP, NP STEM 1/27/2017 Glen Ellyn COL DuPage)  17 COL DuPage)  Host (Carol Stream Crossing APT.				19		
Rain barrel, NP, PP, SWM, BMP, HHW, Q&Q, GR, Rx, COC, COW, BS, PHOS, NL, ER, AB, RE, LP, GC  1/23/2017  Glen Ellyn  1  COL  DuPage)  Host (College of Of DuPage)  WSM, PP, NP STEM  1/27/2017  Glen Ellyn  17  Carol  APT.		1/20/2017	Wheaton		COM	, ,
SWM, BMP, HHW, Q&Q, GR, Rx, COC, COW, BS, PHOS, NL, ER, AB, RE, LP, GC  1/23/2017  Glen Ellyn  COL  DuPage)  Host (College of COL  DuPage)  WSM, PP, NP STEM  1/27/2017  Glen Ellyn  COL  DuPage)  Host (College of Stream Crossing APT.		1/20/2017	VIICaton		COIVI	Scoutsy
Q&Q, GR, Rx, COC, COW, BS, PHOS, NL, ER, AB, RE, LP, GC  1/23/2017  Glen Ellyn  COL  DuPage)  Host (College of Under College						Host
COW, BS, PHOS, NL, ER, AB, RE, LP, GC  1/23/2017  Glen Ellyn  1  COL  DuPage)  Host (College of DuPage)  WSM, PP, NP STEM  1/27/2017  Glen Ellyn  COL  DuPage)  Host (Carol Stream Crossing APT.				2.4		
ER, AB, RE, LP, GC  1/23/2017  Glen Ellyn  1  Host (College of DuPage)  WSM, PP, NP STEM  1/27/2017  Glen Ellyn  COL  DuPage)  Host (Carol Stream Crossing APT.				24		
WSM, PP, NP STEM  1/27/2017  Glen Ellyn  COL  DuPage)  Host (Carol Stream Crossing APT.		1/22/2017	Clara Ellium		601	
WSM, PP, NP STEM  1/27/2017  Glen Ellyn  COL  DuPage)  Host (Carol Stream Crossing APT.	EK, AB, KE, LP, GC	1/23/2017	Glen Ellyn		COL	
WSM, PP, NP STEM  1/27/2017  Glen Ellyn  COL  DuPage)  Host (Carol Stream Crossing APT.						
WSM, PP, NP STEM  1/27/2017  Glen Ellyn  COL  DuPage)  Host (Carol  Stream  Crossing  APT.				1		, ,
Host (Carol Stream Crossing APT.	\\\\\\\\\\\\\\\\\\\\\\\\\\\\\\\\\\\\\\	4 /07 /07 : =	OI 5"		00:	
17 (Carol Stream Crossing APT.	WSM, PP, NP STEM	1/2//2017	Glen Ellyn		COL	
To Stream Crossing APT.						
Carol Crossing APT.						
Carol Crossing APT.				17		
						_
Cooking Oil, Rx 1/31/2017   Stream   COM   Complex)						
228 - 1, -1, -1, -1, -1, -1, -1, -1, -1, -1	Cooking Oil, Rx	1/31/2017	Stream		COM	Complex)
Host						
RB, LP, Q&Q, Rx, 18 (Daisy				18		
Cooking Oil 1/31/2017 Elmhurst COM Scouts)	Cooking Oil	1/31/2017	Elmhurst		COM	Scouts)

Rx, Nutrient Load, LP, Leak Dectection	2/7/2017		28		Host (Glen Ellyn Women's
Tablets		Glen Ellyn		СОМ	Club)
RB, LP, Q&Q, Rx, Cooking Oil	2/7/2017	Glen Ellyn	14	СОМ	Host (Girl Scouts)
SWM, Q&Q, BMP	2/8/2017	Wheaton	1	В	Host (Marianjo y Rehab Hospital)
NP, RB, SWM, Q&Q, BMP	2/8/2017	Wheaton	1	COM	Host (St. Matthew UCC)
Q&Q, NP, PP, RB, SWM, BMP, Rx, GR, COR, GC, LP, AB	2/9/2017	Wheaton	6	СОМ	Host (St. Matthew UCC)
SDC Planning Meeting	2/13/2017	Wheaton	3	GOV	Host (DPC Health Departme nt)
Water Quality Flag	2/13/2017	Wheaton	4	GOV	Host (Wheaton Park District)
AB, CCO, LP, Q&Q, Rx	2/15/2017	Glen Ellyn	22	СОМ	Host (First Presbyteri an Church)
SWM, NP, PP, GC, Lead Free Hoses	2/21/2017	Wheaton	26	GOV	Host (Regional Office of Education )
RB, NP, PP, GB, SWM, BMP, Rx, Q&Q, GR, BS, COR, GC, LP, AB	2/21/2017	Glen Ellyn	20	COL	Host (College of DuPage)
Herbicide usage, Watersheds of DPC, Q&Q, Rx, Lead Free Hoses	2/22/2017	Carol Stream	53	СОМ	Host (Windsor Park)
Rx, Lead Free Hoses, Q&Q	2/23/2017	Elmhurst	4	СОМ	Host (Public Perscpect ives)

#### DUPAGE COUNTY NPDES PERMIT # ILR400502

Rx, Q&Q, COR, BMP	2/23/2017	Glen Ellyn	21	сом	Host (Glen Ellyn Rotary)
WSM Training	2/24/2017	Glen Ellyn	6	COL	Host (College of DuPage)
Sustainable Design Challenge, NP, RB, SWM, Sttream clean- up	2/27/2017	Wheaton	2	В	Host (DPC Fairgroun ds)
			15414		

RB-Rain Barrel, NP-Native Plants, PP-Permeable Pavers, GB- Green Building, SWM- Stormwater Management, BMP-Best Management Practices, HHW-Household Hazardous Waste, Q&Q- Quantity and Quality, GR- Green Roof, BS- Bio Swale, RX- Medicine Disposal, COC - Curbside Compost, COO-Backyard Compost, COW- Indoor Compost, COR - Cooking Oil Recycling, Phos- Phosphates, WS-Watershed Model, GWFM-Groundwater Flow Model, CW- Car Washing, SDC- Sustainable Design Challenge, GC- Green Cleaning, LP- Litter Prevention, AB- Anti Bacterial Soap, ER- Electronic Recycling, WL- Wetland, WQF - Water Quality Flag

Type of Group - B - Business, CB - Community Booth, CE - Community Event, COL - College, COM - Community Group, GOV - Government, ST - Student, T - Teachers, TW - Teacher Workshop, Y - Youth

#### DUPAGE COUNTY NPDES PERMIT # ILR400502

#### **A5. Classroom Educational Material**

#### Goal:

Educate school aged children regarding the basic principles of watersheds and practices to reduce the transfer of pollutants to waterways, including rain gardens, rain barrels, permeable pavers, green roofs, native plants, bioswales, and various source control measures.

### Milestone (Year 1):

Outreach programs with 300 students in attendance.

#### Status:

DuPage County promoted student and teacher education of water quality topics by supporting S.C.A.R.C.E. (School and Community Assistance for Recycling and Composting Education. The following activities were conducted by S.C.A.R.C.E. and supported by DuPage County during the reporting year:

Event (key at bottom)	Date	Location	# of Attend ees	NPDE S Categ ory (key at botto m)	Involveme nt
Q&Q, AB, Coal - Tar	2-Mar- 16	Villa Park	26	Т	School District 45
RB, NP, PP, SWM, BMP, Q&Q, GR, Rx, Phos., LP, AB	2-Mar- 16	Lisle	7	T, ST	Schiesher E.S.
Institute Day Workshop	4-Mar- 16	DuPage County	21	Т	DPC Teachers
WSM	7-Mar- 16	Westmon t	2	T, ST	Maercker E.S.
Water Quality Flag	7-Mar- 16	Carol Stream	32	Т	Roy De Shane
WSM Loan	8-Mar- 16	Addison	1	T, ST	Addison Trail H.S.
WSM Training Workshop	10-Mar- 16	Lisle	2	Т	St. Joan of Arc
Q&Q, Leak Detection Tablets	15-Mar- 16	Naperville	550	ST	Meadow Glen E.S.

LP, RB, Q&Q, Rx	16-Mar-	Villa Park	22	Т	School
, , , , , , , , , , , , , , , , , , , ,	16				District 45
LP, RB, Q&Q, Rx	17-Mar-	Villa Park	4	T, ST	Jefferson
	16				M.S.
RB, PP, NP, SWM, BMP, Q&Q, Rx, GR	23-Mar-	Wheaton	8	T, ST	Franklin
	16				M.S.
WSM	7-Apr-	Carol	1	T, ST	Roy De
	16	Stream			Shane E.S.
LP, Q&Q	8-Apr-	Naperville	5	ST	Owen E.S.
000	16	01 511			
Q&Q	11-Apr-	Glen Ellyn	2	T, ST	Hadley Jr.
DD ND DD CD CIA/AA DAAD OO CD D	16	D	27	+-	High
RB, NP, PP, GB, SWM, BMP, Q&Q, GR, Rx,	14-Apr- 16	Downers	27	Т	St. Mary
Phos.,GC, LP, AB,		Grove			of Gostyn
RB, NP, PP, SWM, BMP, Q&Q, LP	15-Apr-	Downers	27	T, ST	St. Mary
MCNALogo	16	Grove	1	T C+	of Gostyn
WSM Loan	18-Apr- 16	Glen Ellyn	1	T, St	GlenbardS outh H.S.
WSM Loan	19-Apr-	Lisle	1	T, ST	St. Joan of
VVSIVI LOGII	19-Apr-	Lisie	1	1,31	Arc
WSM Loan	20-Apr-	Carol	1	T, ST	Glenbard
WSW LOUIT	16	Stream	_	1,51	North H.S.
Q&Q, RB, NP, PP, SWM, BMP, Phos., LP, AB	22-Apr-	Darien	24	T, ST	Cass Jr.
	16			., .	High
WSM Loan	25-Apr-	Lombard	1	T, ST	Pleasant
VVSIVI Eduli	16	Lombara	1	1,51	lane
					School
WSM Loan	25-Apr-	Winfield	1	T, ST	Wheaton
	16				Christian
					Grammar
WSM	26-Apr-	Winfield	1	T, ST	Wheaton
	16				Christian
					Grammar
WSM	28-Apr-	Hanover	2	T, St	Springwoo
	16	Park			d M.S.
SWM, Stormdrain Medalions	3-May-	Downers	2	T,	Downers
	16	Grove		GOV	Grove
					North & South H.S.
					& Village
					of
					Downers
					Grove
Q&Q, SWM, BMP, RB, NP, PP, Rx, AB, GB	5-May-	Wheaton	1	T, ST	Wheaton
. , , , , , , , , , , , ,		1		1 '	

ND ID	1600			T 6T	
NP, LP	6-May-	Carol	3	T, ST	Roy De
	16	Stream			Shane
WSM	6-May-	Hanover	1	T, ST	Springwoo
	16	Park			d M.S.
WSM	6-May-	Hanover	1	Т	Springwoo
	16	Park			d M.S.
SWM, Stormdrain Medalions, BMP	7-May-	Wheaton	1	Т	Wheaton
Swivi, Stormaram Wedanons, Bivii	16	Wilcaton	-	'	Warrenvill
	10				e South
					H.S.
NA/CD A	10.14	11	1	тст	
WSM	10-May-	Hanover	1	T, ST	Springwoo
	16	Park			d M.S.
SWM, Stormdrain Medalions	12-May-	Glendale	58	Т	Marquard
	16	Heights			t M.S.
Water Quality Flag , Q&Q, Lead - Free Hose	17-May-	Glen Ellyn	1	T	St.
	16				Petronille'
					s
Water Quality Flag Ceremony	18-May-	Lisle	52	T, ST	St. Joan of
Trace: Quality riag continuity	16			., .	Arc
Water Quality Flag Ceremony	20-May-	Winfield	43	T, ST	Wheaton
water Quanty Flag Ceremony	,	wiiiieiu	43	1, 31	
	16				Christian
		_			Grammar
Water Quality Flag Ceremony	20-May-	Carol	56	T, ST	Roy De
	16	Stream			Shane E.S.
WSM	21-May-	Elmhurst	60	ST	Elmhurst
	16				Academy
Sustainable Design Challenge Award	23-May-	Lombard	15	T, ST	Glenbard
Ceremony	16				East H.S.
DVD Loan - Down The Drain	25-May-	Naperville	20	ST	Fry E.S.
DVD Loan - Down The Drain	16	Naperville	20	31	11y L.3.
Webs O all Flor Comme	-	Ch. dala	750	T CT	
Water Quality Flag Ceremony	28-May-	Glendale	750	T, ST	Marquard
	16	Heights			t M.S.
Living Water Workshop	13-Jun-	DuPage	14	Т	City of
	16	County			Aurora
Living Water Workshop	14-Jun-	DuPage	14	T	SCARCE
	16	County			
Living Water Workshop	15-Jun-	DuPage	14	T	SCARCE
	16	County			
Living Water Workshop	16-Jun-	DuPage	14	Т	SCARCE
	16	County	- '		35,52
Living Water Workshop	17-Jun-	-	14	Т	SCARCE
Living Water Workshop		DuPage	14	'	SCARCE
	16	County		<del> </del>	
Water Quality Flag, PP	20-Jun-	Wheaton	1	Т	DuPage
	16				Co.
					Fairgroun
					ds

Living Water Workshop	22-Jun-	DuPage	14	Т	Girl Scouts
Ziving water workshop	16	County	1	'	of
					America
NP	8-Aug-		2	Т	Fellowes
	16		_		
Water Quality Flag, Summer Workshops	12-Aug-	Darien	1	Т	Cantigny
Дами, 1188, сание по	16				
Water Quality Flag	15-Aug-	Darien	2	Т	Cass Jr.
water Quanty riag	15-Aug-	Darien		'	High
Rx, LP, AB, GC, SDC	25-Aug-	Lombard	3	T, ST	Calvary
IX, LF, AB, GC, SDC	16	Lombard	3	1,31	Episcopal
	10				Church
SDC	2E Aug	Lombard	3	Т	College
SDC	25-Aug- 16	Lombard	3	'	Preparato
	10				ry School
					of
					America
Q&Q, RX, COO< GC, AB, Coal Tar	9/13/20	Lombard	18	TW	Wheaton
QQQ, NA, COOK GC, AB, Coal Tal	16	Lombard	10	1 00	Public
	10				Library
Q&Q, Water Quality Flag, RB, LP, Coal Tar,	9/14/20	Hanover	53	Т	College of
SWM, BMP, RX, AB, NP, GR, PP, WS, Water	16	Park	33	'	DuPage
Conservation, HHW, COO, Cooking Oil	10	Paik			Durage
Conservation, Tirriv, Coo, Cooking On					
	0/44/00			_	
Q&Q, Water Quality Flag, GC, AB, LP, RX, RB,	9/14/20	Aurora	28	T	Springwoo
NP, GR, PP, COO, COW,	16				d MS
WS, LP, AB, GR, BS, SWM, HHW, Q&Q, GR, GC,	9/15/20	Glen Ellyn	10	TW	Glendale
COO, PHOS, NP, RB, PP, GB	16				Heights
					Senior
					Center
RB, NP, WQF, COO	9/16/20	Downers	1	Т	SCARCE
	16	Grove			(for
					DuPage
					County
					teachers)
HHW, RX, Cooking Oil	9/21/20	West	75	ST, CB	Blooming
	16	Chicago			dale
					Garden
					Club
WS	9/28/20	Elmhurst	21	T	Blooming
	16				dale
					Public
					Library
					staff
COO, Nutrient Load, RX, RE, AB, LP, GB, PP, GR	9/30/20	West	64	ST, T	Hawthorn
	16	Chicago	1	1	е

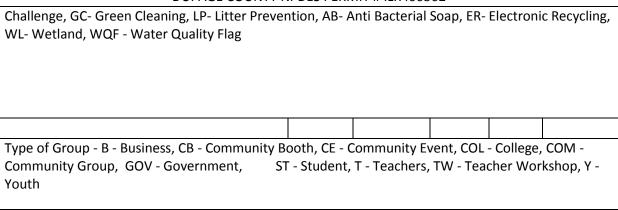
					Elementar y
WQF, GC, LP, RE, Q&Q, COO, PHOS, WS, Nutrients, NP	10/3/20 16	Downers Grove	9	Т	Benjamin Middle School
RB, HHW, LP	10/5/20 16	Elmhurst	24	Y	College of DuPage
WQF, RB, NP, PP, BMP, Q&Q, GR, BS, RX, COO, WS, LP, Water Conservation	10/6/20 16	Wheaton	62	Т	First Presbyteri an Church
Q&Q, COO, GC, AB	10/7/20 16	Darien	26	Т	Carol Stream Organic Garden Club
RB, NP, COO	10/12/2 016	Lombard	30	ST	Cass Jr. High
HHW, NP, Q&Q, COO, GC, LP, RE	10/13/2 016	Lombard	1	Т	Dreisilker Electric Motors, Inc
WSM	10/13/2 016	Lombard	132	Т	College Preparato ry School of America
Green Cleaning, ,Commercial Composting	10/18/2 016	Naperville	18	Т	Glenbard East High School
Comopsting: outdoor, worms, commercial	10/20/2 016	Itasca	18	Т	District 204 Food Service Committe e
HHW, RX, LP, Cooking Oil	10/25/2 016	Naperville	78	ST	SCARCE Green Fair
COR, RX, HHW	10/28/2 016	Carol Stream	50	ST	Wheaton Park District
Living Water Graduate workshop scheduling & prep	11/1/20 16	Glen Ellyn	1	TW	Roy DeShane Elementar y
Water Dynamics Workshop Scheduling & Prep	11/2/20 16	Glen Ellyn	1	TW	SCARCE

RX, COO, COW, COC	11/2/20 16	Villa Park	19	Т	SCARCE
HHW, Q&Q, RX, COR	11/3/20 16	West Chicago	90	ST	Village of Bartlett
WS	11/7/20 16	Lisle	73	T, ST	SCARCE
RB, HHW, Q&Q, RX, COO, COW, LP	11/10/2 016	Glen Ellyn	16	Y	West Chicago Environm ental Commissi on
HHW, RX, Compost: backyard, worms, curbside;	11/12/2 016	Downers Grove	19	Υ	Glen Ellyn Library
Oil Spill Clean-Up kit, Q&Q, HHW, BMP	11/14/2 016	Downers Grove	62	T, ST	Hillcrest Elementar y Girl Scout Troop # 55105
WS	11/16/2 016	Downers Grove	71	T, ST	First United Methodist Church
WS, RB, NP, PP, GB, BMP, SWM, HHW, GR, LP, COR	11/17/2 017	Oak Brook		ST	Downers Grove South High School
RB, NP, PP, GB, SWM, Q&Q, BS, COO, COW, COC, PHOS, WS, SDC, RE, GWFM, NL	11/21/2 016	Lombard	1	Т	Forest Preserve District of DuPage County
PP, SWM, HHW, Q&Q, GR, BS, COW, WS, LP	11/28/2 016	Downers Grove	12	Y	Barnes & Noble
WSM	12/2/20 16	Elmhurst	1	T, ST	Presentati on (Field E.S.)
WSM	12/5/20 16	Elmhurst	1	T, ST	Presentati on (Emerson E. S.)
WSM Loan	12/9/20 16	Downers Grove	2	Т	Host (Downers Grove

### DUPAGE COUNTY NPDES PERMIT # ILR400502

· DESTEIN	VIII // ILIX 1003	, o z		•
				North
				H.S.)
12/12/2	Wood	5	T, ST	Host
1	Dale			(Wood
				Dale
				Junior
				High)
1/9/201	Wheaton	1	Schoo	Host
7			1	(Regional
				Office of
				Education)
1/24/20	Downers	4	T, ST	Host
17	Grove			(O'Neill)
1/25/20	Downers	3	T, ST	Host
17	Grove			(O'Neill)
1/26/20	Glen Ellyn	4	Т	Host
17				(SCARCE)
2/2/201	Elmhurst	1	Т	Host (York
7				H.S.)
2/6/201	Villa Park	18	Т	Host (SD
7				45
				Conservati
				on
				Committe
				e)
	Lombard	5	ST	Host
7				(Glenbard
				East H.S.)
1 -	Wheaton	42	T	Host
17				(Madison
- 4:4				E.S.)
		1		Host
17	Chicago			(Norton
- 1 1				Creek E.S.)
		1	Schoo	Host
17	Chicago		1	(North
2/27/20	D. d.	1	<b>-</b>	Creek E.S.)
	Darien	1		Host
1/				(Eisenhow
	2025			er Jr. High)
	3035			
	1/9/201 7 1/24/20 17 1/25/20 17 1/26/20 17 2/2/201 7 2/6/201 7 2/9/201 7 2/15/20 17 2/17/20	12/12/2 Wood Dale  1/9/201 Wheaton 7  1/24/20 Downers Grove 1/25/20 Downers 17 Grove 1/26/20 Glen Ellyn 17 2/2/201 Elmhurst 7 2/6/201 Villa Park 7  2/9/201 Lombard 7  2/15/20 Wheaton 17  2/17/20 West Chicago 2/24/20 West Chicago 2/27/20 Darien	016       Dale         1/9/201       Wheaton       1         1/24/20       Downers       4         17       Grove       3         17       Grove       1/26/20         1/26/20       Glen Ellyn       4         17       2/2/201       Elmhurst       1         2/6/201       Villa Park       18         2/9/201       Lombard       5         2/15/20       Wheaton       42         17       Chicago       1         2/217/20       West       1         17       Chicago       1         2/27/20       Darien       1         17       Darien       1	12/12/2 016       Wood Dale       5       T, ST         1/9/201 Dale       T, ST       T, ST         1/24/20 Downers Grove       4 T, ST       T, ST         1/25/20 Downers Grove       3 T, ST       T         1/26/20 Glen Ellyn 17       T       T         2/2/201 Elmhurst 1 T       T       T         2/6/201 Villa Park 7       18 T       T         2/9/201 Lombard 7       ST       ST         2/15/20 Wheaton 17       42 T       T         2/17/20 West 17       1 Schoo I       Schoo I         2/24/20 Chicago       T       Schoo I         2/27/20 Darien 17       T       T

RB-Rain Barrel, NP-Native Plants, PP-Permeable Pavers, GB- Green Building, SWM- Stormwater Management, BMP-Best Management Practices, HHW-Household Hazardous Waste, Q&Q- Quantity and Quality, GR- Green Roof, BS- Bio Swale, RX- Medicine Disposal, COC - Curbside Compost, COO-Backyard Compost, COW- Indoor Compost, COR - Cooking Oil Recycling, Phos- Phosphates, WS-Watershed Model, GWFM-Groundwater Flow Model, CW- Car Washing, SDC- Sustainable Design



### DUPAGE COUNTY NPDES PERMIT # ILR400502

### **Section B:**

# **Public Participation/ Involvement**

### **B3. Stakeholder Meeting**

#### Goal:

Organize or serve as a principal participant in a stakeholder meeting that addresses matters pertaining to pollutant reduction on a watershed level.

### Milestone (Year 1):

Hold 6 watershed stakeholder meetings per year.

#### Status:

DuPage County staff held 6 watershed stakeholder meetings throughout the county during the reporting year. These events are open to all members of the public.

Event	Date	Location	# of Attendees	NPDES Category	Involvement
Salt Creek Workshop	8-Mar-16	Addison	40	Education & Outreach	Host, Speaker
East Branch DuPage River Workshop	13-Apr-16	Downers Grove	45	Education & Outreach	Host, Speaker
West Branch DuPage River Tour	28-Apr-16	Multiple	40	Education & Outreach	Host, Speaker
West Branch DuPage River Watershed Green Workshop	5-Oct-16	Naperville	40	Education & Outreach	Host, Speaker
Salt Creek Watershed Green Workshop	26-Oct-16	Addison	40	Education & Outreach	Host, Speaker
East Branch DuPage River Watershed Green Workshop	16-Nov-16	Downers Grove	40	Education & Outreach	Host, Speaker

#### DUPAGE COUNTY NPDES PERMIT # ILR400502

### **B4.** Public Hearing

#### Goal:

Conduct a meeting for the public to provide input as to the adequacy of the established Stormwater Management Program.

### Milestone (Year 1):

Hold one meeting per year for the public to provide input.

#### Status:

The DuPage County Stormwater Management Planning Committee regularly holds monthly meetings on the first Tuesday of each month at 7:30am. At the beginning of each meeting, there is a public comment period which allows members of the public to provide input on the County's Stormwater program. The following meetings were held during the reporting year:

- March 1, 2016
- April 5, 2016
- May 3, 2016
- June 7, 2016
- July 5, 2016- Cancelled
- August 2, 2016
- September 6, 2016
- October 4, 2016
- November 1, 2016
- December 6, 2016
- January 3, 2017
- February 7, 2017

#### DUPAGE COUNTY NPDES PERMIT # ILR400502

### **B6. Program Involvement**

#### Goal:

Conduct assessments to gauge citizen and partner views, behaviors, and concerns pertaining to a variety of topics, including water quality, property management, and residential pollutant control.

### Milestone (Year 1):

Develop and disburse 1 assessment per year.

#### Status:

Surveys were distributed to attendees of the following events:

- Green Infrastructure Design & Maintenance for MS4 Communities
- Green Infrastructure & Grants workshop

DuPage County staff created the "Citizen Reporter App" which provides citizens the opportunity to participate in the water quality program by identifying areas for water quality improvements. By using the app, citizens can report water quality issues such as erosion, stream blockages, algae, dumping, sediment, garbage, and other water quality issues. The Citizen Reporter App can be accessed at:

https://gis.dupageco.org/CitizenReporter/

#### DUPAGE COUNTY NPDES PERMIT # ILR400502

#### **B7.** Other Public Involvement

#### Goal:

Host events, such as Adopt-a-Stream, River Sweep, and Storm Drain Stenciling, where residents are engaged in reducing the transport of pollutant from waterways within DuPage County.

# Milestone (Year 1):

Involve at least 400 participants in public events per year.

#### **Status:**

DuPage County has continued to support public involvement programs to engage residents in reducing the transport of pollutants from waterways within DuPage County.

#### Adopt-A-Stream

Adopt-A-Stream was initiated by DuPage County Stormwater Management in 1995. The program encourages citizen-based stewardship of the County's water resources to keep them healthy, clean and attractive. It supports the belief that everyone can make a difference in the aquatic habitats and general appeal of the County's waterways. Since The Conservation Foundation (TCF) started administering the program, it has grown from 5 participants to 36 groups or individuals. Last year, four of the groups have qualified for signs because they have been cleaning their river or stream sections for two years, at least two times per year. This year another four groups are qualified for signs. This year we had 256 volunteers remove 2,816 lbs of trash from the rivers and streams.

Our kickoff workshop was held on September 15, 2016 at the Forest Preserve District of DuPage County's Urban Stream Research Center. There were 15 people registered for the event and one of them adopted a stream section along the West Branch.

#### 2016 Adopt-A-Stream Statistics

Number of Volunteer Groups: 37

Number of Volunteers: 256

Number of bags of trash: 386

Estimated pounds of trash: 2,816 lbs.

#### DUPAGE COUNTY NPDES PERMIT # ILR400502

#### Conservation @ Home and Conservation @ Work

The Conservation @ Home and Conservation @ Work programs promote the use of native landscaping, rain gardens and rain barrels to homeowners, businesses and developers in DuPage County.

Conservation @ Home/Work provides a way to educate the citizens of DuPage County about storm water and provides them with the resources they can use to improve water quality on their properties. Staff conducts evaluations and certifications of residential properties, school campuses and business properties throughout the county. The Conservation Foundation also provides information and resources for planting and maintaining certified properties and promotes the program through presentations and partnerships. Twenty (20) homes were certified this year. Another 40 homes are in progress sites for certification in the Conservation @ Home program. This year York High School was certified. We are currently working with Edward Hospital to get their campuses ready for certification.

In conjunction with the Conservation @ Home program, the rain barrel program has been very successful. Nine hundred (900) rain barrels have been distributed throughout the county. The rain barrel programs and promotions are occurring in the following DuPage County communities: Addison, Carol Stream, Glen Ellyn, Elmhurst, Villa Park, Lombard, Downers Grove, Warrenville, Wheaton, West Chicago, Naperville, Aurora, Roselle, Lisle, Westmont and Woodridge. There is a county-wide link for DuPage residents to purchase rain barrels. Residents have the option to pick-up their rain barrel or they can have it delivered. There is also a video instructing homeowners on how to install a rain barrel connection on the TCF website.

#### 2016-17 Storm Drain Stenciling

DuPage County supported the Storm Drain Stenciling Program through The Conservation Foundation throughout DuPage County, including townships, municipalities, scouting groups and ecology clubs, to help educate residents about nonpoint-source pollution from stormwater runoff.

There were two school groups, an Eagle Scout, a scout group and a 4-H club involved in the storm drain program. This year we had 69 volunteers participating in the Storm Drain Stenciling program.

### **Volunteer Statistics**

- Number of Participants: 116 (including elementary schools, boy scouts, eagle scouts, residents, and the Village of Westmont)
- Number of door hangers posted: 276
- Number of drains stenciled: 454
- Communities Stenciled: Hanover Park, Lisle, Naperville, Warrenville, Wheaton, Westmont
- Communities continuing permanent drain covers: Addison, Bloomingdale Township, Bolingbrook, Elmhurst, Lisle, Warrenville, Westmont Wheaton

#### DUPAGE COUNTY NPDES PERMIT # ILR400502

#### 2016 River Sweep

This past year was the 25th anniversary of the River Sweep since its inception in 1991. Since then there have been more than 11,700 volunteers that have removed approximately 261 tons of debris. This year more than 9 tons of debris was collected and 3.75 acres of land were restored to native habitat by over 800 volunteers. TCF staff promoted and coordinated the DuPage County River Sweep by encouraging municipal, park district and township coordination of local clean-up areas and volunteer recruitment. Restoration activities at selected sites were facilitated through coordination with the Forest Preserve District of DuPage County. The purpose of the event is to encourage volunteers to "sweep" our rivers clean. In addition to completing the clean-up, volunteers were able to complete 3.75 acres of restoration by removing buckthorn, honeysuckle and garlic mustard. The program brochure, a reduced poster sample and a press release is included with this report.

#### 2016 DuPage River Sweep

Date of Event: May 20, 2017

Number of Participants: 893 volunteers

Area Covered: Approx. 97 miles

Tons of Litter Removed: Approximately 6.6 tons

- West Branch -70.66 miles
  - o Carol Steam 47.36 miles
  - Naperville Downtown Riverwalk, Edgewater, Pioneer
  - Park Dorothy Weigand Park 4.02 miles
  - Naperville-McDowell Grove FP 1.03 miles
  - Naperville-Springbrook I mile
  - Warrenville, St. Charles Rd. to Blackwell 12 miles
  - o Warrenville-Kleinwachter I mile
  - o Wheaton-Winfield Mound 1.75 miles
  - Winfield- 1.5 miles
- East Branch/ Salt Creek -26.01 miles
  - o Addison Salt Creek 3 miles
  - o Bolingbrook, Hidden Lake 3.5 miles
  - o Darien-Ward's Creek -.5 miles
  - O Downers Grove Maple Grove F.P. .56 miles
  - o Glen Ellyn Churchill Woods I.15 miles
  - o Itasca, Springbrook Creek 4 miles
  - Lisle, Community Park, Hitchcock Woods 1.65 miles
  - o Lisle, Morton Arboretum/Hidden Lake 2 miles
  - Lombard 2 miles
  - Oak Brook 5 miles
  - Wood Ridge-Greene Valley 2.65 miles

### DUPAGE COUNTY NPDES PERMIT # ILR400502

# **Section C:**

# **Illicit Discharge Detection and Elimination**

# C1. Storm Sewer Map Preparation

# Goal:

Collect and compile, from a variety of sources, storm sewer maps. These maps identify the locations of storm sewer outfalls discharging into the Waters of the State. The desired end product is one comprehensive, countywide storm sewer atlas.

# Milestone (Year 1):

Complete the storm sewer atlas for 50% of DuPage County.

### Status:

DuPage County Stormwater staff continues to work with townships, municipalities, and other county departments to update the storm sewer atlas with current storm sewer locations. The following updates were completed within the reporting year:

Agency	Date
DuPage County Public Works	3-14-16
Naperville Township	3-29-16
Lisle Township	3-29-16
Milton Township	4-4-16
Village of Downers Grove	4-4-16
Village of Addison	4-20-16
Village of Itasca	4-28-16
York Township	4-28-16
Wayne Township	4-28-16
Village of Wooddale	5-3-16
Village of Glen Ellyn	5-27-16

	2016 ANNUAL FACILITY INSPECTION REPORT	
	DUPAGE COUNTY NPDES PERMIT # ILR400502	
Addison Township		6-10-16
Village of Woodridge		7-14-16
Village of Bensenville		5-10-17
Village of Hanover Park		5-16-17

During the 2016-2017 reporting year, DuPage County Stormwater began the process to combine all storm sewer data for the county into one comprehensive GIS database. Currently each agencies data is in a separate shapefile. Combining this data into one comprehensive layer will simplify tracing and spill response within DuPage County.

#### DUPAGE COUNTY NPDES PERMIT # ILR400502

### C3. Detection/ Elimination Prioritization Plan

#### Goal:

Compile information pertaining to the ten step prioritization plan identified in the DuPage County IDDE Program Technical Guidance.

### Milestone (Year 1):

Complete steps 1 & 2 in the prioritization process.

#### Status:

# Step 1- Define IDDE waterway segments

DuPage County Stormwater Department has three full time staff members who provide GIS mapping support and services for all aspects of watershed planning and management. Comprehensive stream data has been delineated and mapped for all DuPage County streams. DuPage County has six watershed planning areas including: Salt Creek, East Branch of the DuPage River, West Branch of the DuPage River, Sawmill Creek, Des Plaines River Tributaries, and the Fox River Tributaries. The major watersheds, which include Salt Creek, East Branch DuPage River, and West Branch DuPage River, are first divided into subwatersheds. Each larger watershed contains between 10 and 20 subwatersheds. These subwatersheds have been further divided into segments of varying length. The mainstem of each tributary is typically one segments as is each tributary to the subwatershed. These reaches will be used for the outfall inspection prioritization process.

### Step 2- Delineate Subbasins

Each of the six watershed planning areas in DuPage County (Salt Creek, East Branch of the DuPage River, West Branch of the DuPage River, Sawmill Creek, Des Plaines River Tributaries, and the Fox River Tributaries) have been further divided into catchments. These catchments have been established and are currently used for hydraulic modeling purposes. Catchment boundaries are created using site topography, the countywide storm sewer atlas, and schematic data such as bridges, road crossings, and representation of the stream system. These same catchment areas are also being used for outfall prioritization.

#### DUPAGE COUNTY NPDES PERMIT # ILR400502

#### **C5.** Illicit Source Removal Procedures

#### Goal:

Distribute educational materials pertaining to illicit discharges to DuPage County residents and businesses. DuPage County maintains an Illicit Discharge Detection and Elimination Hotline, where interested parties are able to report suspect discharges from the storm sewer system into waterways located within DuPage County. Often, these reported discharges originate from an individual or business that is unaware of the implications of their activities.

# Milestone (Year 1):

Distribute 10 letters, flyers, posters, brochures, or other public education tools.

### Status:

County staff has created over 20 brochures and flyers for distribution as discussed earlier in the education and outreach section of this report. These publications are distributed at each event the County attends as an exhibitor (also discussed in education and outreach section). These documents are available on our website at:

https://www.dupageco.org/EDP/Stormwater Management/1163/

#### DUPAGE COUNTY NPDES PERMIT # ILR400502

### C7. Visual Dry Weather Screening

#### Goal:

Perform the visual screening of MS4 outfalls discharging to Waters of the State during dryweather conditions.

### Milestone (Year 1):

Inspect 10 percent of known outfalls.

#### Status:

During this reporting period, each of the 591 MS4 outfalls within the Salt Creek Watershed were visually inspected for illicit discharges. An additional 37 MS4 outfalls were visually inspected in Black Partridge, Willow Creek, Bensenville Ditch, and the West Branch DuPage River. Based on the results of the visual testing, field chemical tests were performed on 16 outfalls.

In addition, DuPage County staff recently began utilizing the ESRI Arc Collector app for outfall inspections. This allows us to track outfall inspections digitally, eliminating the need for paperwork. Outfall inspection and testing information is entered directly into the database, which is also linked to the outfall map. The storm sewer inventory is also being converted into the Arc Collector app. This allows staff to view the storm sewer atlas on a tablet or smartphone, which increases efficiency in illicit discharge tracing.

### DUPAGE COUNTY NPDES PERMIT # ILR400502

# **C8.** Pollutant Field Testing

### Goal:

Conduct monitoring for the following chemical parameters when visual characterization of the discharge indicates an illicit nature: surfactants, ammonia, potassium, fluoride, conductivity, and pH.

# Milestone (Year 1):

Chemically monitor 50% of outfalls releasing a suspected illicit discharge.

# Status:

During routine monitoring of outfalls within the Salt Creek watershed, 124 outfalls were found to be flowing during dry weather periods (over 72 hours without rainfall over 0.1 inch). Most of the flowing outfalls had not observable indication of illicit discharges, such as color, odor, turbidity or floatables.

	Inspection						
Outfall	Date	Submerged	Discharge	Color	Odor	Turbidity	Floatables
8274532-0645247	9/2/2016	No	Moderate	Clear	None	None	None
9329146-0801312	11/18/2016	Partially	Moderate	Clear			
9329128-0801359	11/18/2016	Partially	Substantial	Clear			
8452684-0238885	2/17/2017	No	Substantial	Clear	None	None	None
9153816-0936849	2/17/2017	No	Moderate				
9156717-0956027	2/17/2017	No	Trickle				
9162630-0889295	2/20/2017	No	Moderate	Brown		Cloudy	
8931440-0753690	6/8/2016	Partially	Trickle	Clear	None	None	None
8929423-0750534	6/8/2016	No	Trickle	Clear	None	None	Algae
8932990-0759859	6/8/2016	Partially	Moderate	Clear	None	None	None
8935812-0769939	6/8/2016	No	Moderate	Clear	None	None	None
8935966-0769955	6/8/2016	Partially	Moderate	Clear	None	None	None
8936523-0772150	6/8/2016	No	Trickle	Clear	None	None	None
8940044-0810193	6/8/2016	No	Trickle	Clear	None	None	None
8946456-0819413	6/8/2016	No	Trickle	Clear	None	None	None
8949617-0822488	6/8/2016	No	Trickle	Clear	None	None	None
8949782-0822402	6/8/2016	No	Trickle	Clear	None	None	None
8962577-0835031	6/8/2016	No	Moderate				
8962457-0835622	6/8/2016	No	Moderate				
8957276-0828532	6/8/2016	No	Substantial				
8957147-0828285	6/8/2016	No	Moderate				
9386786-0690817	6/30/2016	No	Moderate	Clear	None	None	None

# DUPAGE COUNTY NPDES PERMIT # ILR400502

9375732-0706033	6/30/2016	Partially	Trickle	Clear	None	None	None
9316281-0695290	6/30/2016	No	Moderate	Clear	None		None
9375719-0706071	6/30/2016		Moderate	Clear	None	None	None
9320667-0709062	6/30/2016	Partially	Trickle	Clear	None	None	None
9322028-0712663	6/30/2016	Partially	Moderate	Clear	None	None	None
9381474-0700754	7/1/2016	No	Trickle	Clear	None	None	
9381926-0699669	7/1/2016	Fully	Substantial				
9244507-0671959	7/11/2016	No	Trickle	Clear	None	None	None
9245298-0672827	7/11/2016	No	Trickle	Clear	None	Slight	Suds
9395338-0730804	7/12/2016	No	Trickle	Clear	None	None	None
9397176-0732700	7/12/2016	No	Trickle	Clear	None	None	None
9399852-0736269	7/12/2016	No	Trickle	Clear	None	None	Other
9380456-0687207	7/28/2016	No	Moderate	Clear	None	None	None
9382488-0570000	7/28/2016	No	Trickle	Clear	None	None	None
9391291-0574168	7/28/2016	No	Moderate	Clear	None	None	
9382229-0566671	8/2/2016	No	Moderate	Clear	None	None	None
9372666-0558473	8/2/2016	Partially	Trickle	Clear	None	None	None
9374674-0541229	8/2/2016	No	Trickle	Clear	None	None	None
9392084-0531542	8/2/2016	No	Moderate	Clear	None	None	None
9353054-0528542	8/2/2016	Partially	Trickle	Clear	None	None	None
9345163-0528355	8/2/2016	No	Trickle	Clear	None	None	None
9344894-0528353	8/2/2016	No	Moderate	Clear	None	None	None
9361971-0519562	8/2/2016	No	Trickle	Clear	None	None	None
9372541-0497720	8/2/2016		Moderate	Clear	None		
9361183-0506419	8/2/2016	No	Moderate	Clear	None		
9361293-0508852	8/2/2016		Moderate	Clear			
9360909-0510763	8/2/2016	No	Moderate	Clear	None		
8879405-0779483	8/3/2016	Partially	Moderate				
8894896-0886717	8/3/2016	Partially	Substantial				
8739987-0889947	8/3/2016	No	Substantial				
9047697-0846380	8/4/2016	No	Trickle				
9030311-0847626	8/4/2016	No	Trickle				
9028281-0847798	8/4/2016	No	Trickle				
9012891-0860823	8/4/2016	No	Trickle				
8996907-0863067	8/4/2016	No	Moderate				
8988479-0864175	8/4/2016	No	Moderate				
9311621-0568572	8/10/2016	No	Trickle	Clear	None	None	None
9325004-0531416	8/10/2016	No	Trickle	Clear	None	None	None
9319840-0536793	8/10/2016	No	Trickle				
9313629-0531647	8/10/2016	No	Trickle				
9307369-0509368	8/10/2016	No	Trickle	Clear	None	None	None

# DUPAGE COUNTY NPDES PERMIT # ILR400502

9287938-0508567 8/10/2016 Partially Trickle Uear None None 9192898-070808567 8/10/2016 Partially Trickle Clear None None 919186-0711412 9/2/2016 Partially Moderate Clear None Slight None 919186-0711412 9/2/2016 Partially Trickle Clear None Slight None 9193898-0713761 9/2/2016 Partially Moderate Clear None None None None 9191075-0700564 9/2/2016 Partially Trickle Clear None None None None 9191075-0700564 9/2/2016 Partially Trickle Clear None None None None 9191075-0700564 9/2/2016 No Trickle Clear None None None None 9191075-0700564 9/2/2016 No Trickle Clear None None None None 9265297-080390 9/13/2016 No Trickle Clear None None None None 9265297-080390 9/13/2016 No Trickle Clear None None None None 9265297-080390 9/13/2016 No Trickle Clear None None None None 9223336-0713335 9/13/2016 No Trickle Clear None None None None 92337215-0949382 9/13/2016 No Trickle Clear None None None None 92337215-0949382 9/13/2016 No Trickle Clear None None None None 9196524-0754175 9/13/2016 No Trickle Clear None None None None 9196596-0753756 9/13/2016 No Trickle Clear None None None None 9196388-0747165 9/13/2016 No Trickle Clear None None None None None 9193388-0747165 9/13/2016 No Trickle Clear None None None None None 843173-0877737 9/20/2016 No Trickle Clear None None None None None 9875176-0864373 9/20/2016 No Trickle Clear None None None None 9875176-0864373 9/20/2016 No Trickle Clear None None None None 9887405-090625 9/27/2016 No Trickle Clear None None None None 9887405-090625 9/27/2016 No Trickle Clear None None None None 9887405-090625 9/27/2016 No Trickle Clear None None None None 9887405-090625 9/27/2016 No Trickle Clear None None None None 90244766-0780102 10/11/2016 No Trickle Clear None None None None 9024466-0780102 10/11/2016 No Trickle Clear None None None None 9024466-0780102 10/11/2016 No Trickle Clear None None None None 9024466-0780102 10/11/2016 No Trickle Clear None None None None 9024460-0789307 10/12/2016 No Trickle Clear None None None None 9024460-0789307 10/12/2016 No Trickle Clear None None None No	0204224 0540222	0/40/2046	Daniel alle	Culturation	Cl		I	[
9182458-0687233 9/2/2016 Partially Moderate Clear None Slight None 1919166-0711412 9/2/2016 Partially Moderate Clear None Slight Other 1919186-0711412 9/2/2016 Partially Trickle Green None Slight Other 19193898-0713761 9/2/2016 Partially Trickle Clear None None None None 19191075-0700564 9/2/2016 Partially Trickle Clear None None None None 19191075-0700564 9/2/2016 No Trickle Clear None None None None 18763578-0874340 9/2/2016 No Trickle Clear None None None None 20565297-0680390 9/13/2016 No Trickle Clear None None None Algae 19196630-0842123 9/13/2016 No Trickle Clear None None None None 19233386-0713335 9/13/2016 No Trickle Clear None None None None 19237215-0949382 9/13/2016 No Trickle Clear None None None 19365240-054175 9/13/2016 No Trickle Clear None None None 19196596-0753756 9/13/2016 No Trickle Clear None None None 19193386-0747155 9/13/2016 No Trickle Clear None None None None 19193386-0747155 9/13/2016 No Trickle Clear None None None None 19193386-0747155 9/13/2016 No Trickle Clear None None None None 19403173-0877737 9/20/2016 No Trickle Clear None None None None 19403173-0877737 9/20/2016 No Trickle Clear None None None None 1951176-0864373 9/20/2016 No Trickle Clear None None None None 1951176-0864373 9/20/2016 No Trickle Clear None None None None 1951176-0864373 9/20/2016 No Trickle Clear None None None None 19520391-0781223 10/11/2016 No Substantial Clear None None None None 1962391-078123 10/11/2016 No Substantial Clear None None None None 19262391-078123 10/11/2016 No Substantial Clear None None None None 19322619-0779742 10/21/2016 No Trickle Clear None None None None 19322619-0779742 10/21/2016 No Trickle Clear None None None None 19322619-0779742 10/21/2016 No Moderate Clear None None None None None 19322619-0779742 10/21/2016 No Trickle Clear None None None None None 19322619-0779742 10/21/2016 No Moderate Clear None None None None None 1900777-0830228 11/7/2016 No Moderate Clear None None None None 1900777-0830228 11/7/2016 No Moderate Clear None None None None 1900777-0830228 11/7/2016	9281331-0519223	8/10/2016	Partially	Substantial	Clear			
9200051-0697073			Partially		Cloor	None	None	
9199186-0711412 9/2/2016 Partially Trickle Green None Slight Other 9193898-0713761 9/2/2016 Partially Trickle Clear None None None 9191075-0700564 9/2/2016 No Trickle Clear None None None 8763578-0874340 9/2/2016 No Trickle Clear None None None 8763578-0874340 9/2/2016 No Trickle Clear None None None 9265297-0680390 9/13/2016 No Trickle Clear None None None None 91965297-0680390 9/13/2016 No Trickle Clear None None None None 919228386-0713335 9/13/2016 No Trickle Clear None None None None 9237215-0949382 9/13/2016 No Trickle Clear None None None None 9196224-0754175 9/13/2016 No Trickle Clear None None None None 9193386-0713355 9/13/2016 No Trickle Clear None None None None 9193386-0743155 9/13/2016 No Trickle Clear None None None None 9193386-0747155 9/13/2016 No Trickle Clear None None None None 9193386-0747165 9/13/2016 No Trickle Clear None None None None 8764000-0868415 9/15/2016 No Trickle Clear None None None None 8943173-0877737 9/20/2016 No Trickle Clear None None None None 8951576-0864373 9/20/2016 No Trickle Clear None None None None 8951576-0864373 9/20/2016 No Trickle Clear None None None None 8887405-0901625 9/27/2016 No Trickle Clear None None None None 8887405-0901625 9/27/2016 No Substantial Clear None None None None 962391-0781223 10/11/2016 No Substantial Clear None None None None 962391-0781223 10/11/2016 No Substantial Clear None None None None 962391-0781223 10/11/2016 No Substantial Clear None None None None 93200916-0789307 10/12/2016 No Substantial Clear None None None None 93200916-0789307 10/12/2016 No Substantial Clear None None None None 9331679-0768580 10/21/2016 No Substantial Clear None None None None 9322619-0779742 10/21/2016 No Substantial Clear None None None None 9331679-0768580 10/21/2016 No Moderate Clear None None None None 93000916-0789307 10/12/2016 No Moderate Clear None None None None 93000916-0789307 10/12/2016 No Moderate Clear None None None None 931300732-0830199 11/7/2016 No Moderate Clear None None None None 9100777-083028 11/7/2016 No Moderate Clear None None N			5 1: 11					
9193898-0713761         9/2/2016         Partially         Moderate         Clear         None         None           9191075-0700564         9/2/2016         Partially         Trickle         Clear         None         None         None           8763578-0874340         9/2/2016         No         Trickle         Clear         None         None         None           8762611-0877635         9/2/2016         No         Trickle         Clear         None         None         Algae           9196630-0842123         9/13/2016         No         Trickle         Clear         None         None         Algae           9196224-0754175         9/13/2016         No         Trickle         Clear         None         None           9196224-0754175         9/13/2016         No         Trickle         Clear         None         None           9196296-0753756         9/13/2016         No         Trickle         Clear         None         None           9193386-0747165         9/13/2016         No         Trickle         Clear         None         None           8764000-0868415         9/15/2016         No         Trickle         Clear         None         None           893173-08748			,					
9191075-0700564         9/2/2016         Partially         Trickle         Clear         None         None           8763578-0874340         9/2/2016         No         Trickle         Clear         None         None           8762611-0877635         9/2/2016         No         Trickle         Clear         None         None           9265297-0680390         9/13/2016         No         Trickle         Clear         None         None           9196630-0842123         9/13/2016         No         Trickle         Clear         None         None           922838-0731335         9/13/2016         No         Trickle         Clear         None         None           9195659-075375         9/13/2016         No         Trickle         Clear         None         None           9193386-0747165         9/13/2016         No         Trickle         Clear         None         None           9193386-0747165         9/13/2016         No         Trickle         Clear         None         None           8943173-087737         9/20/2016         No         Trickle         Clear         None         None           89313-0883776         9/20/2016         No         Trickle         Clear <td></td> <td></td> <td>,</td> <td></td> <td></td> <td>None</td> <td></td> <td></td>			,			None		
8763578-0874340         9/2/2016         No         Trickle         Clear         None         None           8762611-0877635         9/2/2016         No         Trickle         Clear         None         None         None           9265297-0680390         9/13/2016         No         Trickle         Clear         None         None         Algae           9196630-0842123         9/13/2016         No         Trickle         Clear         None         None         None           9228386-0713335         9/13/2016         No         Trickle         Clear         None         None           9196224-0754175         9/13/2016         No         Trickle         Clear         None         None           9195896-0753756         9/13/2016         No         Trickle         Clear         None         None           9193386-0747165         9/13/2016         No         Trickle         Clear         None         None           8764000-0868415         9/15/2016         No         Trickle         Clear         None         None           893173-08767         9/20/2016         No         Trickle         Clear         None         None           897216-0864373         9/20/2016			,					
8762611-0877635         9/2/2016         No         Trickle         Clear         None         None           9265297-0680390         9/13/2016         No         Trickle         Clear         None         None         Algae           9196630-0842123         9/13/2016         No         Trickle         Clear         None         None         None           9228386-0713335         9/13/2016         No         Moderate         Clear         None         None         None           9196224-0754175         9/13/2016         No         Trickle         Clear         None         None         None           9196596-0753756         9/13/2016         No         Trickle         Clear         None         None         None           9193386-0747165         9/15/2016         No         Trickle         Clear         None         None         None           8764000-0868415         9/15/2016         No         Trickle         Clear         None         None         None           8943173-0877737         9/20/2016         No         Trickle         Clear         None         None         None           899204-098264         9/27/2016         No         Trickle         Clear         N			,					
9265297-0680390 9/13/2016 NO Trickle Clear None None Algae 9196630-0842123 9/13/2016 NO Trickle Clear None None None 9228386-0713335 9/13/2016 NO Moderate Clear None None None 9237215-0949382 9/13/2016 NO Trickle Clear None None None 9196524-0754175 9/13/2016 NO Trickle Clear None None None 9196596-0753756 9/13/2016 NO Trickle Clear None None None 9193388-0747165 9/13/2016 NO Trickle Clear None None None 8764000-0868415 9/15/2016 NO Trickle Clear None None None 8843173-0877737 9/20/2016 NO Trickle Clear None None None 8943173-0877737 9/20/2016 NO Trickle Clear None None None 8955176-0864373 9/20/2016 NO Trickle Clear None None None 8892704-0926264 9/27/2016 NO Moderate Clear None None None 88892704-0926264 9/27/2016 NO Trickle Clear None None None 88841573-0748481 10/5/2016 NO Substantial Clear None None None 8841573-0748481 10/5/2016 NO Substantial Clear None None None 9262391-0781223 10/11/2016 Partially Trickle Clear None None None 9322619-0779742 10/21/2016 NO Substantial Clear None None None 9322519-0779742 10/21/2016 NO Substantial Clear None None None 9322619-0779742 10/21/2016 NO Trickle Clear None None None 932094-0772149 10/21/2016 NO Trickle Clear None None None 932094-0772149 10/21/2016 NO Trickle Clear None None None 932094-0772149 10/21/2016 NO Moderate Clear None None None 932094-073249 10/21/2016 NO Moderate Clear None None None 932094-073249 11/7/2016 NO Moderate Clear None None None 9330194-0825270 11/7/2016 NO Trickle Clear None None None 9100723-083030 11/7/2016 NO Trick								
9196630-0842123 9/13/2016 No Trickle Clear None None None 9228386-0713335 9/13/2016 No Moderate Clear None None None 9237215-0949382 9/13/2016 No Trickle Clear None None None 9196596-0753756 9/13/2016 No Trickle Clear None None None None 9196596-0753756 9/13/2016 No Trickle Clear None None None None 8764000-0868415 9/13/2016 No Trickle Clear None None None None 8764000-0868415 9/15/2016 No Trickle Clear None None None None 8943173-0877737 9/20/2016 No Trickle Clear None None None None 895176-0864373 9/20/2016 No Trickle Clear None None None None 8892704-0926264 9/27/2016 No Moderate Clear None None None None 8882704-0926264 9/27/2016 No Trickle Clear None None None None 8887405-0901625 9/27/2016 No Substantial Clear None None None None 9262391-0781223 10/11/2016 No Substantial Clear None None None 9262391-0781223 10/11/2016 Partially Trickle Clear None None None 9322619-0779742 10/21/2016 No Substantial Clear None None None 9322619-0779742 10/21/2016 No Substantial Clear None None None 9322619-0779742 10/21/2016 No Substantial Clear None None 9322619-0779742 10/21/2016 No Trickle Clear None Cloudy 932094-0772149 10/21/2016 No Trickle Clear None Cloudy 9340094-0772149 10/21/2016 No Trickle Clear None None None None 93200916-0789307 10/12/2016 No Trickle Clear None None None None 93200916-0789307 10/12/2016 No Trickle Clear None None None None 93200916-0789307 10/12/2016 No Trickle Clear None None None None 93200916-0789307 10/21/2016 No Trickle Clear None None None None 93200916-0789307 10/21/2016 No Moderate Clear None None None None None 93200916-0789309 11/7/2016 No Moderate Clear None None None None None 93200916-0789309 11/7/2016 No Moderate Clear None None None None 93300916-0789309 11/7/2016 No Moderate Clear None None None None 9100723-0830193 11/7/2016 No Moderate Clear None None None None 9100723-0830193 11/7/2016 No Moderate Clear None None None None 9100723-0833019 11/7/2016 No Moderate Clear None None None None 9100723-0833019 11/7/2016 No Trickle Clear None None None None 9100806-083019 11/7/2016 N								
9228386-0713335         9/13/2016         No         Moderate         Clear         None         None           9237215-0949382         9/13/2016         No         Trickle         Clear         None         None           9196224-0754175         9/13/2016         No         Trickle         Clear         None         None         None           9196596-0753756         9/13/2016         No         Trickle         Clear         None         None         None           9193386-0747165         9/13/2016         No         Trickle         Clear         None         None         None           8764000-0868415         9/15/2016         No         Trickle         Clear         None         None         None           8943173-087773         9/20/2016         No         Trickle         Clear         None         None         None           8936284-0883776         9/20/2016         No         Moderate         Clear         None         None         None           8887405-0901625         9/27/2016         No         Substantial         Clear         None         None         None           8841573-0748481         10/5/2016         No         Substantial         Clear         None								
9237215-0949382 9/13/2016 No Trickle Clear None None None 9196224-0754175 9/13/2016 No Trickle Clear None None None 9196386-0753756 9/13/2016 No Trickle Clear None None None 9193386-0747165 9/13/2016 No Trickle Clear None None None 876400-0868415 9/15/2016 No Trickle Clear None None None 8943173-0877737 9/20/2016 No Trickle Clear None None None 89575176-0864373 9/20/2016 No Trickle Clear None None None 8956284-0883776 9/20/2016 No Moderate Clear None None None 8892704-0926264 9/27/2016 No Trickle Clear None None None 8887405-0901625 9/27/2016 No Substantial Clear None None None 8841573-0748481 10/5/2016 No Substantial Clear None None None 8841573-0748481 10/5/2016 No Substantial Clear None None None 9262391-0781223 10/11/2016 Partially Trickle Clear None None None 9322619-0779742 10/21/2016 No Substantial Clear None None None 9322619-0779742 10/21/2016 No Substantial Clear None Clear None None 9331679-0768580 10/21/2016 No Trickle Clear None Cloudy 9340094-0772149 10/21/2016 Partially Moderate Clear None Cloudy 9340094-0772149 10/21/2016 Partially Moderate Clear None None None None 8825155-0893136 10/24/2016 No Moderate Clear None None None None 8825155-0893136 10/24/2016 No Moderate Clear None None None None 910077-0830228 11/7/2016 No Moderate Clear None None None None 910077-0830238 11/7/2016 No Moderate Clear None None None 910077-0830238 11/7/2016 No Moderate Clear None None None None 910077-0830238 11/7/2016 No Moderate Clear None None None 910077-0830238 11/7/2016 No Moderate Clear None None None 910077-0830238 11/7/2016 No Moderate Clear None None None 9100314-0825270 11/7/2016 No Trickle Clear None None None 9133014-0825270 11/7/2016 Partially Moderate Clear None None None 9133014-0825270 11/7/2016 Partially Moderate Clear None None None 9133014-0825270 11/7/2016 Partially Trickle Clear None None None						None	None	
9196224-0754175         9/13/2016         No         Trickle         Clear         None         None         None           9196596-0753756         9/13/2016         No         Trickle         Clear         None         None         None           9193386-0747165         9/13/2016         No         Trickle         Clear         None         None         None           8764000-0868415         9/15/2016         Moderate         Clear         None         None         None           893173-0877737         9/20/2016         No         Trickle         Clear         None         None           8975176-0864373         9/20/2016         No         Moderate         Clear         None         None           8936284-0883776         9/20/2016         No         Moderate         Clear         None         None           8892704-0926264         9/27/2016         No         Trickle         Clear         None         None           8887405-0901625         9/27/2016         No         Substantial         Clear         None         None           8841573-0748481         10/5/2016         No         Substantial         Clear         None         None           9264766-0780102         10	9228386-0713335		No		Clear	None	None	None
9196596-0753756         9/13/2016         No         Trickle         Clear         None         None         None           9193386-0747165         9/13/2016         No         Trickle         Clear         None         None         None           8764000-0868415         9/15/2016         Moderate         Clear         None         None         None           8943173-0877737         9/20/2016         No         Trickle         Clear         None         None         None           8936284-0883776         9/20/2016         No         Moderate         Clear         None         None         None           8887405-0901625         9/27/2016         No         Trickle         Clear         None         None         None           8841573-0748481         10/5/2016         No         Substantial         Clear         None         None         None           9262391-0781223         10/11/2016         Partially         Trickle         Clear         None         None         None           9300916-0789307         10/12/2016         No         Substantial         Clear         None         Included the properties of	9237215-0949382	9/13/2016	No					
9193386-0747165         9/13/2016         No         Trickle         Clear         None         None           8764000-0868415         9/15/2016         Moderate         Clear         None         None           8943173-0877737         9/20/2016         No         Trickle         Clear         None         None           8975176-0864373         9/20/2016         No         Trickle         Trickle         None         None         None           8892704-0926264         9/27/2016         No         Trickle         Clear         None         None         None           8887405-0901625         9/27/2016         No         Substantial         Clear         None         None         None           8841573-0748481         10/5/2016         No         Substantial         Clear         None         None         None           9264766-0780102         10/11/2016         No         Trickle         Clear         None         None           9322619-0779742         10/21/2016         No         Substantial         Clear         None         None           9331679-0768580         10/21/2016         No         Trickle         Clear         None         None           9793365-0847350	9196224-0754175	9/13/2016	No	Trickle	Clear	None	None	None
8764000-0868415         9/15/2016         Moderate         Clear         None         None           8943173-0877737         9/20/2016         No         Trickle         Clear         None         None           8975176-0864373         9/20/2016         No         Trickle         Image: Clear control of the control of t	9196596-0753756	9/13/2016	No	Trickle	Clear	None	None	None
8943173-0877737         9/20/2016         No         Trickle         Clear         None         None           8975176-0864373         9/20/2016         No         Trickle         Trickle         Trickle         None         None           8936284-0883776         9/20/2016         No         Moderate         Clear         None         None         None           8892704-0926264         9/27/2016         No         Trickle         Clear         None         None         None           8841573-0748481         10/5/2016         No         Substantial         Clear         None         None         None           9262391-0781223         10/11/2016         Partially         Trickle         Clear         None         None           9300916-0789307         10/12/2016         No         Substantial         Clear         None         Incompared           9322619-0779742         10/21/2016         Partially         Moderate         Clear         None         Incompared           9331679-0768580         10/21/2016         Partially         Moderate         Green         None         Cloudy           9771842-0828061         10/24/2016         No         Trickle         Clear         None         None	9193386-0747165	9/13/2016	No	Trickle	Clear	None	None	None
8975176-0864373         9/20/2016         No         Trickle         Image: Clear control of the	8764000-0868415	9/15/2016		Moderate	Clear	None		None
8936284-0883776         9/20/2016         No         Moderate         Clear         None         None           8892704-0926264         9/27/2016         No         Trickle         Clear         None         None         None           8887405-0901625         9/27/2016         No         Substantial         Clear         None         None         None           8841573-0748481         10/5/2016         No         Substantial         Clear         None         None           9262391-0781223         10/11/2016         No         Trickle         Clear         None         None           9300916-0789307         10/12/2016         No         Substantial         Clear         None	8943173-0877737	9/20/2016	No	Trickle	Clear	None	None	None
8892704-0926264         9/27/2016         No         Trickle         Clear         None         None           8887405-0901625         9/27/2016         No         Substantial         Clear         None         None           8841573-0748481         10/5/2016         No         Substantial         Clear         None         None           9262391-0781223         10/11/2016         Partially         Trickle         Clear         None	8975176-0864373	9/20/2016	No	Trickle				
8887405-0901625         9/27/2016         No         Substantial         Clear         None         None           8841573-0748481         10/5/2016         No         Substantial         Clear         None         None           9262391-0781223         10/11/2016         Partially         Trickle         Clear         None	8936284-0883776	9/20/2016	No	Moderate	Clear	None	None	None
8841573-0748481         10/5/2016         No         Substantial         Clear         None         None           9262391-0781223         10/11/2016         Partially         Trickle         Clear         None         —           9264766-0780102         10/11/2016         No         Trickle         —         —           9300916-0789307         10/12/2016         No         Substantial         Clear         None         —           9322619-0779742         10/21/2016         Partially         Moderate         Clear         —         —           9324146-0769858         10/21/2016         No         Trickle         —         —         —           9331679-0768580         10/21/2016         Partially         Moderate         Green         None         Cloudy           9340094-0772149         10/21/2016         Fully         Moderate         Orange         Sulfide         Slight           8771842-0828061         10/24/2016         No         Moderate         Clear         None         None           8825155-0893136         10/24/2016         No         Moderate         Clear         None         None           9100777-0830228         11/7/2016         No         Moderate         Clea	8892704-0926264	9/27/2016	No	Trickle	Clear	None	None	None
9262391-0781223         10/11/2016         Partially         Trickle         Clear         None         9264766-0780102         10/11/2016         No         Trickle         Clear         None         930916-0789307         10/12/2016         No         Substantial         Clear         None         9322619-0779742         10/21/2016         Partially         Moderate         Clear         Clear         9324146-0769858         10/21/2016         No         Trickle         9331679-0768580         10/21/2016         Partially         Moderate         Green         None         Cloudy           9340094-0772149         10/21/2016         Fully         Moderate         Orange         Sulfide         Slight           8771842-0828061         10/24/2016         No         Trickle         Clear         None         None         Algae           8793365-0847350         10/24/2016         No         Moderate         Clear         None         None         None           8825155-0893136         10/24/2016         No         Moderate         Clear         None         None         None           9100777-0830228         11/7/2016         No         Moderate         Clear         None         None         None           9129133-0823380 <t< td=""><td>8887405-0901625</td><td>9/27/2016</td><td>No</td><td>Substantial</td><td>Clear</td><td>None</td><td>None</td><td>None</td></t<>	8887405-0901625	9/27/2016	No	Substantial	Clear	None	None	None
9264766-0780102         10/11/2016         No         Trickle         —         —         —         —         —         —         —         —         —         —         —         —         —         —         —         —         —         —         —         —         —         —         —         —         —         —         —         —         —         —         —         —         —         —         —         —         —         —         —         —         —         —         —         —         —         —         —         —         —         —         —         —         —         —         —         —         —         —         —         —         —         —         —         —         —         —         —         —         —         —         —         —         —         —         —         —         —         —         —         —         —         —         —         —         —         —         —         —         —         —         —         —         —         —         —         —         —         —         —         —         — <t< td=""><td>8841573-0748481</td><td>10/5/2016</td><td>No</td><td>Substantial</td><td>Clear</td><td>None</td><td>None</td><td>None</td></t<>	8841573-0748481	10/5/2016	No	Substantial	Clear	None	None	None
9300916-0789307         10/12/2016         No         Substantial         Clear         None         9322619-0779742         10/21/2016         Partially         Moderate         Clear         None         9324146-0769858         10/21/2016         No         Trickle         Trickle         Trickle         None         Cloudy         Partially         Moderate         Green         None         Cloudy         Partially         Moderate         Green         None         Cloudy         Partially         Moderate         Orange         Sulfide         Slight         Slight         Partially         Moderate         Clear         None         None         Algae           8771842-0828061         10/24/2016         No         Moderate         Clear         None         None <td>9262391-0781223</td> <td>10/11/2016</td> <td>Partially</td> <td>Trickle</td> <td>Clear</td> <td>None</td> <td></td> <td></td>	9262391-0781223	10/11/2016	Partially	Trickle	Clear	None		
9322619-0779742         10/21/2016         Partially         Moderate         Clear         9324146-0769858         10/21/2016         No         Trickle         Trickle         Trickle         Trickle         Trickle         Slight         10/21/2016         Partially         Moderate         Green         None         Cloudy         Moderate         Slight         Slight         10/21/2016         No         Trickle         Clear         None         None         Algae           8793365-0847350         10/24/2016         No         Moderate         Clear         None         None         None           8825155-0893136         10/24/2016         No         Moderate         Clear         None         None         None           9100723-0830193         11/7/2016         No         Moderate         Clear         None         None         None           910086-0830169         11/7/2016         No         Trickle         Clear         None         None         None           9133014-0825270         11/7/2016         Partially         Trickle         Clear         None         None         None           9114682-0836341         11/8/2016         No         Trickle         Clear         None         None         No	9264766-0780102	10/11/2016	No	Trickle				
9324146-0769858         10/21/2016         No         Trickle         Green         None         Cloudy           9331679-0768580         10/21/2016         Partially         Moderate         Green         None         Cloudy           9340094-0772149         10/21/2016         Fully         Moderate         Orange         Sulfide         Slight           8771842-0828061         10/24/2016         No         Trickle         Clear         None         None         Algae           8793365-0847350         10/24/2016         No         Moderate         Clear         None         None         None           8825155-0893136         10/24/2016         No         Moderate         Clear         None         None         None           9100723-0830193         11/7/2016         No         Moderate         Clear         None         None         None           9100777-0830228         11/7/2016         No         Trickle         Clear         None         None         None           9129133-0823380         11/7/2016         No         Trickle         Clear         None         None         None           9114682-0836341         11/7/2016         Partially         Trickle         Clear         None<	9300916-0789307	10/12/2016	No	Substantial	Clear	None		
9331679-0768580         10/21/2016         Partially         Moderate         Green         None         Cloudy           9340094-0772149         10/21/2016         Fully         Moderate         Orange         Sulfide         Slight           8771842-0828061         10/24/2016         No         Trickle         Clear         None         None         Algae           8793365-0847350         10/24/2016         No         Moderate         Clear         None         None         None           8825155-0893136         10/24/2016         No         Moderate         Clear         None         None         None           9100723-0830193         11/7/2016         No         Moderate         Clear         None         None         None           9100777-0830228         11/7/2016         No         Moderate         Clear         None         None         None           910806-0830169         11/7/2016         No         Trickle         Clear         None         None         None           9129133-0823380         11/7/2016         No         Trickle         Clear         None         None         None           9114682-0836341         11/7/2016         Partially         Moderate         Other <td>9322619-0779742</td> <td>10/21/2016</td> <td>Partially</td> <td>Moderate</td> <td>Clear</td> <td></td> <td></td> <td></td>	9322619-0779742	10/21/2016	Partially	Moderate	Clear			
9340094-0772149         10/21/2016         Fully         Moderate         Orange         Sulfide         Slight           8771842-0828061         10/24/2016         No         Trickle         Clear         None         None         Algae           8793365-0847350         10/24/2016         No         Moderate         Clear         None         None         None           9825155-0893136         10/24/2016         No         Moderate         Clear         None         None         None           9100723-0830193         11/7/2016         No         Moderate         Clear         None         None         None           9100777-0830228         11/7/2016         No         Moderate         Clear         None         None         None           9100806-0830169         11/7/2016         No         Trickle         Clear         None         None         None           9129133-0823380         11/7/2016         No         Trickle         Clear         None         None         None           9133014-0825270         11/7/2016         Partially         Moderate         Other         Fuel         Slight         Oil           8912282-0887748         11/8/2016         No         Trickle	9324146-0769858	10/21/2016	No	Trickle				
8771842-0828061         10/24/2016         No         Trickle         Clear         None         None         Algae           8793365-0847350         10/24/2016         No         Moderate         Clear         None         None         None           8825155-0893136         10/24/2016         No         Moderate         Clear         None         None         None           9100723-0830193         11/7/2016         No         Moderate         Clear         None         None         None           9100777-0830228         11/7/2016         No         Moderate         Clear         None         None         None           9100806-0830169         11/7/2016         No         Trickle         Clear         None         None         None           9129133-0823380         11/7/2016         No         Trickle         Clear         None         None         None           9134682-0836341         11/7/2016         Partially         Moderate         Other         Fuel         Slight         Oil           8912282-0887748         11/8/2016         No         Trickle         Clear         None         None         None	9331679-0768580	10/21/2016	Partially	Moderate	Green	None	Cloudy	
8793365-0847350         10/24/2016         No         Moderate         Clear         None         None           8825155-0893136         10/24/2016         No         Moderate         Clear         None         None           9100723-0830193         11/7/2016         No         Moderate         Clear         None         None           9100777-0830228         11/7/2016         No         Moderate         Clear         None         None           9100806-0830169         11/7/2016         No         Trickle         Clear         None         None           9129133-0823380         11/7/2016         No         Trickle         Clear         None         None           9133014-0825270         11/7/2016         Partially         Trickle         Other         Fuel         Slight         Oil           8912282-0887748         11/8/2016         No         Trickle         Clear         None         None         None	9340094-0772149	10/21/2016	Fully	Moderate	Orange	Sulfide	Slight	
8825155-0893136         10/24/2016         No         Moderate         Clear         None         None           9100723-0830193         11/7/2016         No         Moderate         Clear         None         None           9100777-0830228         11/7/2016         No         Moderate         Clear         None         None           9100806-0830169         11/7/2016         No         Trickle         Clear         None         None           9129133-0823380         11/7/2016         No         Trickle         Clear         None         None           9133014-0825270         11/7/2016         Partially         Trickle         Trickle         Slight         Oil           8912282-0887748         11/8/2016         No         Trickle         Clear         None         None         None	8771842-0828061	10/24/2016	No	Trickle	Clear	None	None	Algae
9100723-0830193         11/7/2016         No         Moderate         Clear         None         None         None           9100777-0830228         11/7/2016         No         Moderate         Clear         None         None         None           9100806-0830169         11/7/2016         No         Trickle         Clear         None         None         None           9129133-0823380         11/7/2016         No         Trickle         Clear         None         None         None           9133014-0825270         11/7/2016         Partially         Trickle         Other         Fuel         Slight         Oil           8912282-0887748         11/8/2016         No         Trickle         Clear         None         None         None	8793365-0847350	10/24/2016	No	Moderate	Clear	None	None	None
9100777-0830228         11/7/2016         No         Moderate         Clear         None         None         None           9100806-0830169         11/7/2016         No         Trickle         Clear         None         None         None           9129133-0823380         11/7/2016         No         Trickle         Clear         None         None         None           9133014-0825270         11/7/2016         Partially         Trickle         Trickle         Slight         Oil           8912282-0887748         11/8/2016         No         Trickle         Clear         None         None         None	8825155-0893136	10/24/2016	No	Moderate	Clear	None	None	None
9100806-0830169         11/7/2016         No         Trickle         Clear         None         None         None           9129133-0823380         11/7/2016         No         Trickle         Clear         None         None         None           9133014-0825270         11/7/2016         Partially         Trickle         Trickle         Trickle         Slight         Oil           8912282-0887748         11/8/2016         No         Trickle         Clear         None         None         None	9100723-0830193	11/7/2016	No	Moderate	Clear	None	None	None
9129133-0823380         11/7/2016         No         Trickle         Clear         None         None         None           9133014-0825270         11/7/2016         Partially         Trickle	9100777-0830228	11/7/2016	No	Moderate	Clear	None	None	None
9133014-0825270         11/7/2016         Partially         Trickle         Slight         Oil           9114682-0836341         11/7/2016         Partially         Moderate         Other         Fuel         Slight         Oil           8912282-0887748         11/8/2016         No         Trickle         Clear         None         None         None	9100806-0830169	11/7/2016	No	Trickle	Clear	None	None	None
9114682-0836341         11/7/2016         Partially         Moderate         Other         Fuel         Slight         Oil           8912282-0887748         11/8/2016         No         Trickle         Clear         None         None         None	9129133-0823380	11/7/2016	No	Trickle	Clear	None	None	None
9114682-0836341         11/7/2016         Partially         Moderate         Other         Fuel         Slight         Oil           8912282-0887748         11/8/2016         No         Trickle         Clear         None         None         None	9133014-0825270	11/7/2016	Partially	Trickle				
8912282-0887748 11/8/2016 No Trickle Clear None None None	9114682-0836341		Partially	Moderate	Other	Fuel	Slight	Oil
	8912282-0887748		No	Trickle		None	_	None
	8896394-0907880		No	Trickle				

# DUPAGE COUNTY NPDES PERMIT # ILR400502

9121381-0712049	11/9/2016	No	Moderate	Clear	None	None	None
9370495-0774499	11/18/2016	No	Trickle	Clear	None	None	None
9381775-0776925	11/18/2016	No	Moderate	Clear	None	None	None
9210900-0921742	11/18/2016	Partially	Trickle	Clear	Sulfide		
9306712-0778789	12/2/2016	Partially	Trickle	Clear	None	None	None
9193898-0713761	2/1/2017	Partially	Moderate	Clear	None		
9265297-0680390	2/1/2017	No	Trickle	Clear	None		
9193386-0747165	2/1/2017	Partially	Trickle	Clear	None	Slight	
8739987-0889947	2/16/2017	No	Moderate	Clear	None	None	None
8762611-0877635	2/16/2017	No	Trickle	Clear	None	None	None
8763578-0874340	2/16/2017	No	Trickle	Clear	None	Cloudy	Other
8771842-0828061	2/16/2017	No	Trickle	Clear	None	Slight	Algae
8793365-0847350	2/16/2017	No	Trickle	Clear	None	None	None
8825155-0893136	2/16/2017	No	Moderate	Clear	None	None	None
9381775-0776925	2/17/2017		Trickle	Clear			
9370495-0774499	2/17/2017	No	Trickle	Clear	None	None	None
9381775-0776925	2/17/2017	Fully	Moderate	Clear	None	None	None
9324146-0769858	2/17/2017	No	Trickle	Clear	None	None	None
9340094-0772149	2/17/2017	Fully	Moderate	Orange	None	None	None
9196630-0842123	2/17/2017	No	Trickle	Clear	None	None	None

Of the flowing outfalls, the following were sampled for the presence of pollutants and illicit discharges:

Outfall	Inspectio n Date	Dischar ge	Col or	Odo r	Turbidi ty	Floatabl es	pH (S U)	Temperat ure (°C)	Specific Conducta nce (uS/cm)	Ammon ia (mg/L)	Surfacta nts (mg/L)	Flouri de (mg/L)
827453	II Date	ge	OI .		Ly	C3	٥,	uie ( C)	(us/ciii)	(1115/ -)	(1116/ L)	(1116/ L)
2-												
064524		Modera	Clea	Non								
7	9/2/2016	te	r	e	None	None	7	22.4	494.5	na	0.25	na
827453	3/2/2010	te	'	C	None	NOTIC		22.4	434.3	Ha	0.23	IIa
2-												
064524	10/19/20		Clea	Non								
7	16	na	r	e	None	None	na	na	na	0	0.1	0
919389	10	TIU			TTOTIC	TTOTIC	110	110	110	·	0.1	
8-												
071376		Modera	Clea	Non								
1	2/1/2017	te	r	е	na	na	na	na	na	na	0.25	0
926529												
7-												
068039			Clea	Non								
0	2/1/2017	Trickle	r	е	na	na	na	na	na	na	0.25	0
922838												
6-												
071333												
5	2/1/2017	na	na	na	na	na	na	na	na	na	0.25	0.3
919338			Clea	Non								
6-	2/1/2017	Trickle	r	e	Slight	na	na	na	na	na	0.5	0.3

# DUPAGE COUNTY NPDES PERMIT # ILR400502

1 1	ı	ı	, ,	)	LCCOIN	II INI DES	J I LIV	V    #  L \4 	00302		1	
074716												
5												
873998												
7-												
088994	2/16/201	Modera	Clea	Non								
7	7	te	r	e	None	None	7	na	na	na	0.25	0
876357	-			_							0.20	
8-												
087434	2/16/201		Clea	Non								
0	7	Trickle	r	e	Cloudy	Other	6.5	na	na	na	0.25	0
877184	<u> </u>	THERE	·		Cioday	Other	0.5	110	Tiu	110	0.23	
2-												
082806	2/16/201		Clea	Non								
1	7	Trickle	r	e	Slight	Algae	6	na	na	na	0.25	0
879336	,	HICKIE	<u>'</u>	-	Jilgiit	Aigae	0	IIa	IIa	IIa	0.23	0
5-												
084735	2/16/201		Clea	Non								
064733	7	Trickle	r	e	None	None	6.5	na	na	na	0.25	0
882515		HICKIE	1	е	None	None	0.5	IId	IId	IId	0.25	0
5-	2/16/201	Madan	Clas	Nan								
089313	2/16/201	Modera	Clea	Non	N1		6.5				0.25	0
6	7	te	r	е	None	None	6.5	na	na	na	0.25	0
919338												
6-	2/47/204		<u></u>	١								
074716	2/17/201		Clea	Non							0.5	
5	7	na	r	е	None	None	na	na	na	0.1	0.5	na
926239												
1-												
078122	2/17/201		Clea	Non								
3	7	na	r	е	na	None	6	na	na	na	0	0
937049												
5-												
077449	2/17/201		Clea	Non								
9	7	Trickle	r	е	None	None	6	na	na	na	0.25	0
932414												
6-												
076985	2/17/201		Clea	Non								
8	7	Trickle	r	e	None	None	6.5	na	na	na	0.25	0
919663			]	]								
0-												
084212	2/17/201		Clea	Non								
3	7	Trickle	r	е	None	None	6.5	na	na	0.41	0.5	na

#### DUPAGE COUNTY NPDES PERMIT # ILR400502

### Section D:

# **Construction Site Runoff Control**

#### **D4. Site Plan Review Procedures**

#### Goal:

Review construction permit submittals to identify opportunities for avoidance of impacts to channels, wetlands, and adjoining property and require all necessary erosion and sediment control plans.

# Milestone (Year 1):

Review 100 construction permit submittals per year.

### Status:

DuPage County Stormwater conducts reviews of permit applications for unincorporated DuPage County as well as several municipalities. During the reporting year, 180 reviews were conducted for Stormwater Permits, which contain wetlands, floodplain, over 2500 square feet of net new impervious area, or propose post-construction BMPs.

Total Number of Stormwater Permits reviewed					
Village of Addison	1				
Village of Bartlett	3				
Village of Bensenville	8				
Village of Burr Ridge	3				
Village of Clarendon Hills	1				
City of Darien	9				
Unincorporated DuPage Co.	87				
Elk Grove Village	2				
City of Elmhurst	2				
Village of Glendale Heights	2				
Village of Hanover Park	1				
Village of Hinsdale	9				
Village of Itasca	4				
Village of Lisle	6				
Village of Lombard	4				
City of Naperville	3				
Village of Roselle	2				

# DUPAGE COUNTY NPDES PERMIT # ILR400502

Village of Wayne	6
City of West Chicago	12
Village of Westmont	2
City of Wheaton	9
Village of Winfield	3
City of Wood Dale	1
Total Countywide	180

#### DUPAGE COUNTY NPDES PERMIT # ILR400502

# **D6. Site Inspection/ Enforcement Procedures**

#### Goal:

Inspect, in unincorporated areas of DuPage County, to ensure that disturbed sites meet soil erosion and sediment control requirements outlined in the DuPage County Countywide Stormwater and Flood Plain Ordinance. The Ordinance mandates that all developments provide both temporary and permanent erosion and sediment control and those developments disturbing one acre or greater of land shall comply with the requirements of general permit ILR10.

# Milestone (Year 1):

Forty percent enforcement actions initiated, versus the total number of inspections performed per year.

#### **Status:**

A total of 1396 sediment and erosion control inspections were conducted in unincorporated areas by DuPage County staff on development sites during the reporting year. An inspection is required prior to any excavation or movement of soil. Additionally, all erosion control measures indicated on the approved grading plans must be in place and maintained until final grading approval. A total of 44 enforcement cases were conducted during that time period, which is 3% of the total inspections conducted.

#### DUPAGE COUNTY NPDES PERMIT # ILR400502

### **Section E:**

# **Post- Construction Runoff Control**

### **E2.** Regulatory Control Program

#### Goal:

Review of the regulatory framework established by the DuPage County Countywide Stormwater and Flood Plain Ordinance. Following review, the need for changes in the Ordinance text, performance of community audits, general certification adoption, or development of technical quidance may be recognized.

# Milestone (Year 1):

Perform one regulatory activity.

#### Status:

- The DuPage County Countywide Stormwater and Flood Plain Ordinance (DCCSFPO) was reviewed in 2016 to determine if updates were needed in order to comply with the updated ILR40 permit. As the DCCSFPO is a countywide ordinance, the regulations apply to the entire county and all municipalities must be at least as stringent as the DCCSFPO. Staff is currently completing a review of the ILR40 and the DCCSFPO (last updated in 2013) to comply with additional requirements included with the 2016 revisions to the ILR40 permit (2016).
- DuPage County contracted with an engineering consultant to perform audits on 3 municipalities; the City of Elmhurst, the City of Darien, and the Village of Glendale Heights.
- A subgroup to the DuPage County Municipal Engineers group was created to provide technical assistance and guidance materials. This subgroup generated sample specifications for dry wells and rain gardens which can be provided to permit applications to be used as a template for the design of these practices on residential properties.

#### DUPAGE COUNTY NPDES PERMIT # ILR400502

# E3. Long Term O&M Procedures

#### Goal:

Maintain DuPage County owned property on which native vegetation was established for pollutant control purposes. These properties typically contain riparian, wetland, or floodplain areas or post-construction best management practices.

# Milestone (Year 1):

Maintain 55% of DuPage County owned properties that have been planted with native vegetation.

#### Status:

DuPage County Stormwater Management oversees the native vegetation management on all County-owned facilities and properties.

DuPage County owns a total of 38 properties throughout the county that have been planted with native vegetation and are managed as natural areas and naturalized stormwater facilities. In addition, there are 10 best management practices on the county campus that are planted with native vegetation. Over 100 inspections were conducted on these natural areas during the reporting year.

#### DUPAGE COUNTY NPDES PERMIT # ILR400502

# **E4. Pre-Construction Review of BMP Designs**

### Goal:

Certify, for permit approval, permit submittals. Approval is granted to submittals that are in compliance with the DuPage County Countywide Stormwater and Flood Plain Ordinance, which requires post-construction best management practices (PCBMPs) for all developments with a 2,500 square foot net increase in impervious surfaces.

# Milestone (Year 1):

Certify 30% of permit submittals.

### Status:

A total of 180 Stormwater Permits were submitted during the reporting year. Of these, a total of 63 permits which included post construction BMPs were approved by DuPage County during the reporting period, which constitutes 35%.

<b>Total Number of Stormwater Permits Approved</b>	
Village of Bartlett	1
Village of Bensenville	4
Village of Burr Ridge	2
Village of Clarendon Hills	1
City of Darien	2
Unincorporated DuPage Co.	40
Elk Grove Village	1
City of Elmhurst	1
Village of Glendale Heights	1
Village of Hanover Park	1
Village of Hinsdale	6
Village of Itasca	2
Village of Lisle	3
Village of Lombard	3
City of Naperville	1
Village of Roselle	1
Village of Wayne	2
City of West Chicago	6
Village of Westmont	1
City of Wheaton	6
Village of Winfield	1
Total Countywide	86

#### DUPAGE COUNTY NPDES PERMIT # ILR400502

# **E6. Post-Construction Inspections**

#### Goal:

Conduct post-construction inspections at sites containing post-construction best management practices, wetland buffer, riparian enhancement, or wetland mitigation.

# Milestone (Year 1):

Inspect 100 post-construction inspections per year.

#### Status:

Any development site that is proposed to be planted with native vegetation as part of the best management practice, wetland buffer, riparian enhancement, or wetland mitigation requirements for a Stormwater Management Permit is required to undergo an establishment period from 1 to 5 years, depending on the type of project and planting method. The permitee is required to conduct maintenance and monitoring of the planted native vegetation. Each site is inspected annually by county staff to ensure compliance. The following inspections were conducted by County staff during the reporting year:

	No. of	Sign
Municipality	Inspections	Offs
Bartlett	1	
Bensenville	11	1
Burr Ridge	10	
Carol Stream		1
Clarendon Hills	1	
Darien	8	1
Elk Grove	2	
Elmhurst	8	3
Glendale		
Heights	3	
FPD	15	2
Hinsdale	2	
Itasca	6	
Lemont	2	
Lisle	11	2
Lombard	13	3
Naperville	26	4
Oakbrook		
Terrace	2	

# DUPAGE COUNTY NPDES PERMIT # ILR400502

Roselle	3	
Unincorporated	63	15
Warrenville	3	1
Wayne	4	
West Chicago	22	7
Westmont	4	
Wheaton	10	3
Winfield	5	
Woodridge	1	1
Wayne		
Township	1	
Total	215	42

#### DUPAGE COUNTY NPDES PERMIT # ILR400502

#### **E7. Other Post-Construction Runoff Controls**

### Goal:

Annual training in current green infrastructure or low impact design techniques.

# Milestone (Year 1):

Train 80% of applicable employees and contractors involved in the management of public surfaces.

#### Status:

On November 30, 2016, DuPage County Stormwater Management held a Green Infrastructure Design and Maintenance seminar. The county hosted the seminar which was free of charge to provide an opportunity for municipalities to receive training in Green Infrastructure in accordance with the annual training requirements of the ILR40. The following municipalities were in attendance. Additionally, the seminar was recorded and a video link was provided to all attendees to share with new and seasonal employees as well as employees who were not able to attend in person:

Municipality	Registered Attendees
Addison	6
Bartlett	1
Batavia	2
Bensenville	2
Bloomingdale	2
Bloomingdale Township	1
Bolingbrook	1
Burr Ridge	1
Carol Stream	5
Darien	1
Downers Grove	1
Downers Grove Township	1
DuPage County	22
Elk Grove Village	1
Elmhurst	6
Glen Ellyn	4
Glendale Heights	3
Hanover Park	2
Lisle	2
Lisle Township	2

# DUPAGE COUNTY NPDES PERMIT # ILR400502

Lombard	5
Milton Township	2
Naperville	1
Naperville Township	2
Oak Brook	2
Roselle	1
Villa Park	3
Warrenville	1
Wayne Township	2
West Chicago	5
Westmont	5
Wheaton	2
Willowbrook	1
Winfield	1
Winfield Township	2
Woodridge	2
York Township	1

#### DUPAGE COUNTY NPDES PERMIT # ILR400502

# **Section F:**

# **Pollution Prevention/ Good Housekeeping**

# F1. Employee Training Program

#### Goal:

Send staff to training to learn procedures and practices that will minimize the discharge of pollutants from municipal operations into the storm sewer system. Examples of training topics include automobile maintenance, hazardous material storage, landscaping and lawn care, parking lot and street cleaning, pest control, pet waste collection, road salt application and storage, roadway and bridge maintenance, spill response and prevention, and storm drain system cleaning.

# Milestone (Year 1):

25% of staff members attending training per year.

### Status:

On September 27, 2016 DuPage County partnered with the DuPage River Salt Creek Workgroup in holding the 2016 Public Roads Deicing Workshop. This workshop was free of charge to provide an opportunity for municipalities to receive training in Pollution Prevention in municipal operations in accordance with the annual training requirements of the ILR40.

# DUPAGE COUNTY NPDES PERMIT # ILR400502

# F2. Inspection and Maintenance Program

### Goal:

Follow established procedures to remove accumulated timber debris from stormwater facilities that have potential to cause a regional stormwater problem.

# Milestone (Year 1):

Remove 200 cubic yards of timber debris from drainageways.

# Status:

As shown in the table below, over 300 cubic yards of debris have been removed from DuPage County waterways during the reporting year.

Location	Date	Cubic Yards Debris Removed
Lindenwood Park	3/7/2016	50
Lindenwood Park	3/8/2016	80
Mack Rd. at West Branch DuPage River	May-16	145
East Branch Trib. #7	Jun-16	30
Total	March 1, 2016 to February 28, 2017	305

#### DUPAGE COUNTY NPDES PERMIT # ILR400502

# F3. Municipal Operations, Stormwater Control

### Goal:

Develop standard operating procedures and checklists for municipal operators to use to assess the need for pollution prevention measures for wash water, spills, leaks, debris, deicing materials, and other chemicals on their property.

# Milestone (Year 1):

10 corrections made in response to assessments.

#### Status:

During the reporting year, DuPage County staff created a "Good Housekeeping" checklist to be utilized by county, municipal, and township staff in order to self-assess operations and procedures at each facility. The checklist will be updated regularly based on feedback from these agencies as well as to include any new requirements or best practices. The checklist can be found here:

https://www.dupageco.org/EDP/Stormwater Management/Water Quality/54206/

#### DUPAGE COUNTY NPDES PERMIT # ILR400502

# F5. Flood Management/ Assess Guidelines

#### Goal:

Ensure that new flood management projects assess the impacts on water quality and examine existing projects for incorporation of additional water quality protection devices or practices.

### Milestone (Year 1):

Complete 1 watershed plan, or components thereof, approved by the Stormwater Management Planning Committee and County Board per year.

#### Status:

During the reporting year, DuPage County staff has been working to complete 5 water quality based watershed plans. These plans were funded in part by an IEPA 319 grant for Development of Watershed Plans for Impaired Waterways. The watersheds that are being studied include: St. Joseph Creek, Winfield Creek, Sawmill Creek, Kress Creek, and Klein Creek. Drafts of all 5 watershed plans have been completed and submitted to the IEPA for review.

DuPage County has also partnered with the DuPage River Salt Creek Workgroup and the Chicago Metropolitan Agency for Planning on the Lower Salt Creek Watershed Plan, which is a Water Quality Based plan. Work continued during the reporting year to finalize the Watershed Resource Inventory and work began on the draft Watershed Plan.

#### DUPAGE COUNTY NPDES PERMIT # ILR400502

#### **SECTION C**

# **Monitoring Data**

DuPage County in partnership with the cooperating municipal and township permit holders listed in the cover letter have collected a substantial amount of information, including monitoring data, during the reporting period as members of the DuPage River Salt Creek Workgroup.

The DRSCW water quality monitoring program is made up of two components: 1) Bioassessment and 2) DO monitoring.

#### **BIOASSESSMENT**

Overview and Sampling Plan

A biological and water quality survey, or "biosurvey", is an interdisciplinary monitoring effort coordinated on a waterbody specific or watershed scale. This may involve a relatively simple setting focusing on one or two small streams, one or two principal stressors, and a handful of sampling sites or a much more complex effort including entire drainage basins, multiple and overlapping stressors, and tens of sites. The DRSCW bioassessment is the latter. The DRSCW bioassessment program began in 2007 with sampling in the West Branch DuPage River, East Branch DuPage River and Salt Creek watersheds. From 2009-2016, each watershed was sampled on a 3-year rotation beginning with the West Branch DuPage River watershed in 2006. Beginning in 2017, watershed will be sampled in a 5-year rotation ensuring that each watershed will be sampled during the effective period of the ILR40 permit. The bioassessment program functions under a quality assurance plan agreed on with the Illinois Environmental Protection Agency (http://drscw.org/wp/bioassessment/). Table 1 details the bioassessment sampling dates for each DRSCW watershed.

Table 1. Bioassessment sampling dates for the DRSWC watershed

Watershed	Sampling Completed (year)	Sampling Scheduled (year)	
West Branch DuPage River	2007, 2009, 2012, 2015	2020	
East Branch DuPage River	2007, 2011, 2014	2019	
Salt Creek	2007, 2010, 2013, 2016	2021	

The DRSCW bioassessment program utilizes standardized biological, chemical, and physical monitoring and assessment techniques employed to meet three major objectives:

- 1) Determine the extent to which biological assemblages are impaired (using IEPA guidelines);
- 2) Determine the categorical stressors and sources that are associated with those impairments; and,

#### DUPAGE COUNTY NPDES PERMIT # ILR400502

3) Add to the broader databases for the DuPage River and Salt Creek watersheds to track and understand changes through time in response to abatement actions or other influences.

The data collects as part of the bioassessment is processed, evaluated, and synthesized as a biological and water quality assessment of aquatic life use status. The assessments are directly comparable to previously conducted bioassessments such that trends in status can be examined and causes and sources of impairment can be confirmed, amended, or removed. A final report containing a summary of major findings and recommendations for future monitoring, follow-up investigations, and any immediate actions that are needed to resolve readily diagnosed impairments is prepared following each bioassessment. The bioassessment reports are posted on the DRSCW at <a href="http://drscw.org/wp/bioassessment/">http://drscw.org/wp/bioassessment/</a>. It is not the role of the bioassessments to identify specific remedial actions on a site specific or watershed basis. However, the baseline data provided by the bioassessments contributes to the Integrated Priority System that was developed to help determine and prioritize remedial projects (<a href="http://drscw.org/wp/projectidentification-and-prioritization-system/">http://drscw.org/wp/projectidentification-and-prioritization-system/</a>).

Sampling sites for the bioassessment were determined systematically using a geometric design supplemented by the bracketing of features likely to exude an influence over stream resource quality, such as CSOs, dams and wastewater outfalls. The geometric site selection process starts at the downstream terminus or "pour point" of the watershed (Level 1 site), then continues by deriving each subsequent "panel" at descending intervals of one-half the drainage area (D.A.) of the preceding level. Thus, the drainage area of each successive level decreases geometrically. This results in in seven drainage area levels in each of the three watersheds, starting at the largest (150 sq. mi) and continuing through successive panels of 75, 38, 19, 9, 5 and 2 sq. mi. Targeted sites are then added to fill gaps left by the geometric design and assure complete spatial coverage in order to capture all significant pollution gradients including reaches that are impacted by wastewater treatment plants (WWTPs), major stormwater sources, combined sewer overflows (CSOs) and dams. The number of sampling sites by method/protocol and watershed are listed in Table 2 and illustrated in Figure 1.

# Representativeness - Reference Sites

Data is collected from selected regional reference sites in northeastern Illinois preferably to include existing Illinois EPA and Illinois DNR reference sites, potentially being supplemented with other sites that meet the Illinois EPA criteria for reference conditions. One purpose of this data will be to index the biological methods used in this study that are different from Illinois EPA and/or DNR to the reference condition and biological index calibration as defined by Illinois EPA.

In addition, the current Illinois EPA reference network does not yet include smaller headwater streams, hence reference data is needed to accomplish an assessment of that data. Presently thirteen (13) reference sites have been established.

#### DUPAGE COUNTY NPDES PERMIT # ILR400502

**Table 2**. Number of sampling sites in the DRSCW project area.

Method/Protocol	West Branch DuPage River (2013)	East Branch DuPage River (2014)	Salt Creek (2016)	Reference Sites (2006- 2016)	Total Sites
Biological sampling					
Fish	44	36	51	13	144
Macroinvertebrates	44	36	51	13	144
QHEI	44	36	51	13	144
Water Column Chemical/Physical Sampling					
Nutrients*	44	36	51	6	137
Water Quality Metals	44	36	51	6	137
Water Quality Organics	18	11	16	6	51
Sediment Sampling	18	11	16	6	51

<sup>\*</sup>Also included indicators or organic enrichment and ionic strength, total suspended solids (TSS), DO, pH and temperature

The bioassessment sampling includes four (4) sampling methods/protocols: biological sampling, Qualitative Habitat Evaluation Index (QHEI), water column chemical/physical parameter sampling and sediment chemistry. The biological sampling includes two assemblages: fish and macroinvertebrates.

#### FISH

### Methodology

Methods for the collection of fish at wadeable sites was performed using a tow-barge or longline pulsed D.C. electrofishing apparatus (MBI 2006b). A Wisconsin DNR battery powered backpack electrofishing unit was used as an alternative to the long line in the smallest streams (Ohio EPA 1989). A three-person crew carried out the sampling protocol for each type of wading equipment sampling in an upstream direction. Sampling effort was indexed to lineal distance and ranged from 150-200 meters in length. Non-wadeable sites were sampled with a raft-mounted pulsed D.C. electrofishing device in a downstream direction (MBI 2007). Sampling effort was indexed to lineal distance over 0.5 km. Sampling was conducted during a June 15-October 15 seasonal index period.

Samples from each site were processed by enumerating and recording weights by species and by life stage (y-o-y, juvenile, and adult). All captured fish were immediately placed in a live well, bucket, or live net for processing. Water was replaced and/or aerated regularly to maintain adequate D.O. levels in the water and to minimize mortality. Fish not retained for voucher or other purposes were released back into the water after they had been identified to species,

#### DUPAGE COUNTY NPDES PERMIT # ILR400502

examined for external anomalies, and weighed either individually or in batches. While the majority of captured fish were identified to species in the field, any uncertainty about the field identification required their preservation for later laboratory identification. Identification was made to the species level at a minimum and to the sub-specific level if necessary. Vouchers were deposited and verified at The Ohio State University Museum of Biodiversity (OSUMB) in Columbus, OH.

#### Results

The fish sampling results presented in this report summarize the findings for the mainstem reaches of the East Branch DuPage River, the West Branch DuPage River and Salt Creek. Information on the tributaries and detailed analysis of all results can be found at <a href="http://drscw.org/wp/bioassessment/">http://drscw.org/wp/bioassessment/</a>.

The fish and macroinvertebrate results are presented as Index of Biotic Integrity (IBI) scores. IBI is an evaluation of a waterbodies biological community in a manner that allows the identification, classification and ranking of water pollution and other stressors. IBIs allow the statistical association of various anthropogenic influences on a water body with the observed biological activity in said water body and in turn the evaluation of management interventions in a process of adaptive management. Chemical testing of water samples produce only a snapshot of chemical concentrations while an IBI allows an evaluation of the net impact of chemical, physical and flow variables on a biological community structure. Dr. James Karr formulated the IBI concept in 1981.

# East Branch DuPage River

Fish assemblage conditions throughout the East Branch DuPage River watershed a in the poor and fair ranges (Figure 1). However, the mainstem assemblages show similar quality or modest improvement at nearly all sites when 2014 data is compare to 2011 and approach 2007 levels. Prior to the modification of the Churchill Woods dam in 2001, fish assembles upstream of the dam, were essentially that of a pond and dominated by sunfish, bullheads, golden shiner, and mosquito fish. Downstream of the dam, the fish assemblage reflected more lotic, stream like conditions with populations of sand shiner, johnny darter, horneyhead chub and rock bass. Since the modification of the Churchill Woods dam, eight new species have been recorded and other populations have expanded their ranges above the former dam site. Additionally, in 2014, two new species (banded darter and round goby) were recorded in the lower reaches of the East Branch. The appearance of the banded darter, a sensitive species, is a sign of improved quality in the lower nine miles of the main stem.

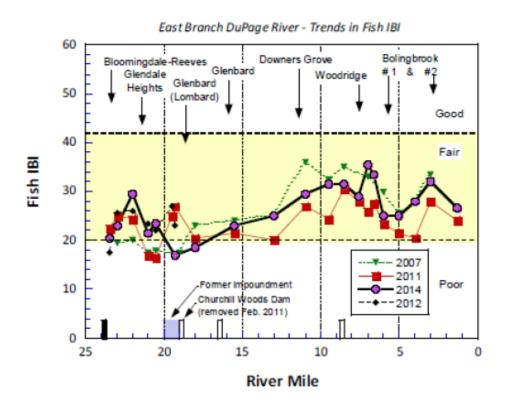
### West Branch DuPage River

All survey sites fell consistently in the poor or lower fair ranges with slightly higher scores downstream from RM 8.1 and the Fawell Dam (Figure 2). No West Branch sites met the 41-point criterion synonymous with a good quality assemblage.

### DUPAGE COUNTY NPDES PERMIT # ILR400502

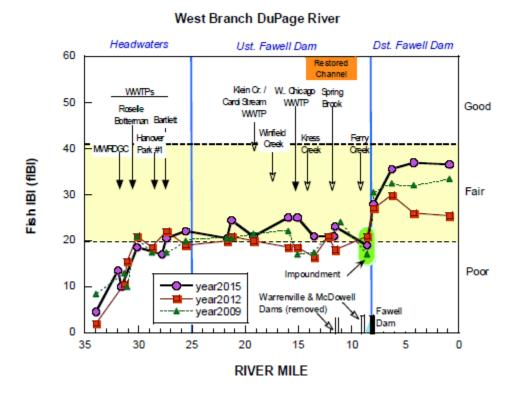
It should be noted that the Fawell dam is a barrier to several fish species. The DRSCW in cooperation with DuPage County and Forest Preserve District of DuPage County plans to modify the Fawell Dam to allow for fish passage. This project is expected to be completed by 2018.

**Figure 1.** Fish IBI scores in the East Branch DuPage River, 2014, 2011-12 and 2007 in relation to municipal POTW dischargers. Bars along the x-axis depict mainstem dams or weirs (only black bars impede fish passage). The shaded area demarcates the "fair" narrative range.



#### DUPAGE COUNTY NPDES PERMIT # ILR400502

**Figure 2.** Fish IBI scores in the West Branch DuPage River, 2015, 2011-12 and 2007 in relation to municipal POTW dischargers. Bars along the x-axis depict mainstem dams or weirs (only black bars impede fish passage). The shaded area demarcates the "fair" narrative range.



### Salt Creek

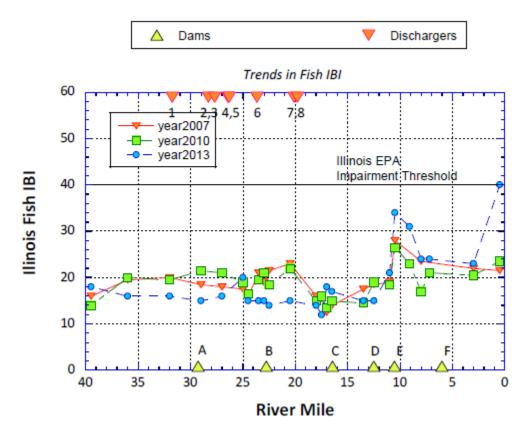
With the exception of the site located at River Mile 0.5, fish assemblages sampled in Salt Creek were in poor to fair condition throughout the mainstem (Figure 3). In 2013, the site near the mouth of Salt Creek (river mile 0.5) was rated "good". The increase in fish iBi is attributed to the removal of the Hoffman Dam on the main stem of the Des Plaines River in June 2012.

It should be noted that the Fullersburg Woods Dam (dam E on Figure 4) is a barrier to several fish species, notably johnny darters and hornyhead chubs, two species that should be found throughout most of the mainstem. The DRSCW in cooperation with DuPage County and Forest Preserve District of DuPage County plans to modify the Fullersburg Woods Dam to allow for fish passage. This project is expected to be completed by 2023.

Fish assemblage data from the 2016 Salt Creek bioassessment was not available at the time of the 2016-2017 MS4 Annual Report and will be included in the 2017-2018 MS4 Annual Report due on June 1, 2018.

#### DUPAGE COUNTY NPDES PERMIT # ILR400502

**Figure 3.** Fish IBI scores in Salt Creek, 2013, 2010, and 2007 in relation to municipal POTW dischargers. Triangles along the x-axis depict mainstem dams or weirs. The back line demarcates the IEPA impairment threshold.



#### **M**ACROINVERTEBRATES

### Methodology

The macroinvertebrate assemblage is sampled using the Illinois EPA (IEPA) multi-habitat method (IEPA 2005). Laboratory procedures followed the IEPA (2005) methodology for processing multihabitat samples by producing a 300-organism subsample with a scan and prepick of large and/or rare taxa from a gridded tray. Taxonomic resolution is performed to the lowest practicable resolution for the common macroinvertebrate assemblage groups such as mayflies, stoneflies, caddisflies, midges, and crustaceans, which goes beyond the genus level requirement of IEPA (2005). However, calculation of the macroinvertebrate IBI followed IEPA methods in using genera as the lowest level of taxonomy for mIBI calculation and scoring.

#### Results

The macroinvertebrate sampling results presented in this report summarize the findings for the mainstem reaches of the East Branch DuPage River, the West Branch DuPage River and Salt

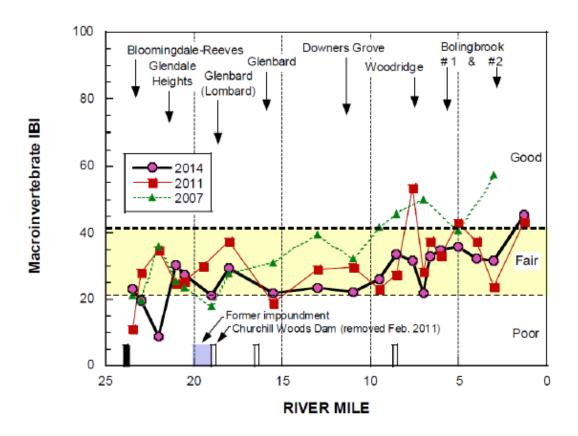
#### DUPAGE COUNTY NPDES PERMIT # ILR400502

Creek. Information on the tributaries and detailed analysis of all results can be found at http://drscw.org/wp/bioassessment/.

# East Branch DuPage River

Macroinvertebrate collections from the 2014 East Branch watershed survey fell entirely within the fair or poor quality ranges with the exception of a single "good" site on the lower mainstem (Figure 4). Assemblages throughout the study area are predominated by facultative and tolerant organisms most often associated with elevated nutrients, dissolved solids and low DO.

**Figure 4.** Macroinvertebrate IBI scores in the East Branch DuPage River, 2014, 2011-12 and 2007 in relation to municipal POTW dischargers. Bars along the x-axis depict mainstem dams or weirs (only black bars impede fish passage). The shaded area demarcates the "fair" narrative range.



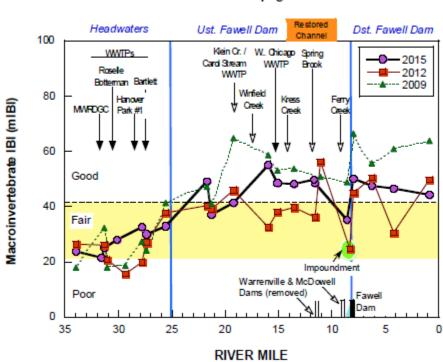
### West Branch DuPage River

With few exceptions, West Branch macroinvertebrate assemblages from the upper, headwater reach reflected degraded but similar quality between 2007, 2009, 2012 and 2015 (Figure 5). The combination urban drainage, marginal habitat quality and a series of four major WWTP discharges in the small drainage were considered major contributors.

#### DUPAGE COUNTY NPDES PERMIT # ILR400502

In both 2009 and 2015, major improvement in mIBI scores and clearly good mIBI ratings were detected upstream from Klein Creek and the Carol Stream WWTP (Figure 5). In 2009 and 2015, consistently good quality was maintained along the remaining length of the West Branch downstream to the mouth. In 2006, this downstream improving trend was more erratic; still 5 of the 8 sites between Klein Creek and the mouth exceeded Illinois criteria. In contrast, the 2012 trend was much less distinct as narrative ratings vacillated between a fair or lower good range status through most of the lower 20 mainstem river miles.

**Figure 5.** Macroinvertebrate IBI scores in the West Branch DuPage River, 2015, 2011-12 and 2007 in relation to municipal POTW dischargers. Bars along the x-axis depict mainstem dams or weirs (only black bars impede fish passage). The shaded area demarcates the "fair" narrative range.



#### West Branch Dupage River

#### Salt Creek

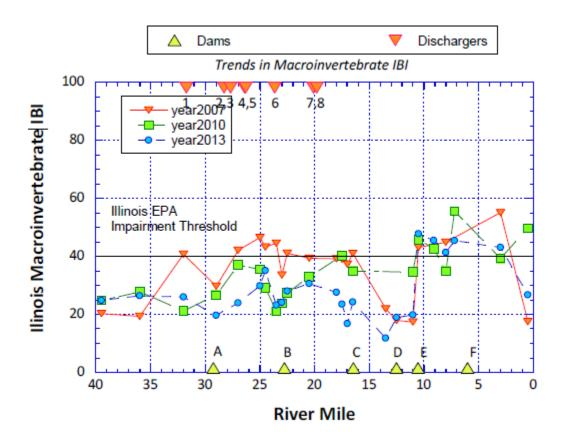
In 2013, macroinvertebrate communities sampled from the mainstem of Salt Creek were rated as Fair upstream from the Fullersburg Woods Dam, and rated good at five of six sites sampled downstream from the dam, and Fair at the other site (Figure 6). Longitudinally, scores decreased downstream from Spring Brook relative to those upstream. The confluence with Spring Brook marks the reach where several POTWs discharge in short succession. Otherwise, no clear longitudinal pattern was evident.

#### DUPAGE COUNTY NPDES PERMIT # ILR400502

In the 2016, the Oak Meadows Dam (dam B on Figure 4) was removed in a project sponsored by the Forest Preserve District of DuPage County, DuPage County Stormwater Management, and the DRSCW. Macroinvertebrate sampling to document the effects of this dam removal is scheduled for 2017.

Macroinvertebrate data from the 2016 Salt Creek bioassessment was not available at the time of the 2016-2017 MS4 Annual Report and will be included in the 2017-2018 MS4 Annual Report due on June 1, 2018.

**Figure 6.** Macroinvertebrate IBI scores in Salt Creek, 2013, 2010, and 2007 in relation to municipal POTW dischargers. Triangles along the x-axis depict mainstem dams or weirs. The back line demarcates the IEPA impairment threshold.



# **HABITAT**Methodology

Physical habitat was evaluated using the Qualitative Habitat Evaluation Index (QHEI) developed by the Ohio EPA for streams and rivers in Ohio (Rankin 1989, 1995; Ohio EPA 2006b) and as modified by MBI for specific attributes. Attributes of habitat are scored based on the overall

#### DUPAGE COUNTY NPDES PERMIT # ILR400502

importance of each to the maintenance of viable, diverse, and functional aquatic faunas. The type(s) and quality of substrates, amount and quality of instream cover, channel morphology, extent and quality of riparian vegetation, pool, run, and riffle development and quality, and gradient used to determine the QHEI score which generally ranges from 20 to less than 100. QHEI scores and physical habitat attribute were recorded in conjunction with fish collections.

#### Results

The QHEI data presented in this report summarize the findings for the mainstem reaches of the East Branch DuPage River, the West Branch DuPage River and Salt Creek. Information on the tributaries and detailed analysis of all results can be found at <a href="http://drscw.org/wp/bioassessment/">http://drscw.org/wp/bioassessment/</a>.

The physical habitat of a stream is a primary determinant of biological quality. Streams in the glaciated Midwest, left in their natural state, typically possess riffle-pool-run sequences, high sinuosity, and well-developed channels with deep pools, heterogeneous substrates and cover in the form of woody debris, glacial tills, and aquatic macrophytes. The QHEI categorically scores the basic components of stream habitat into ranks according to the degree to which those components are found in a natural state, or conversely, in an altered or modified state.

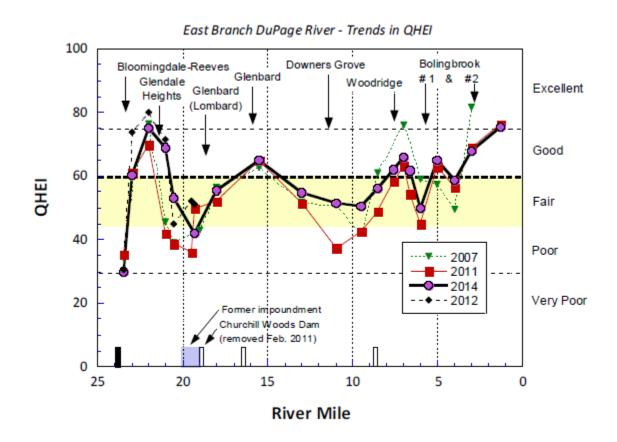
# East Branch DuPage River

Based on QHEI scores, mainstem habitat quality fell mostly in the fair to good ranges, but varied by location (Figure 7). Substrate embeddedness was a common characteristic of the mainstem as riffle or pool embeddedness was recorded at all but one location (EB23/RM 22.0).

Since the modification of the Churchill Woods dam in 2011, QHEI scores within and upstream of the former dam have increased by reflecting the appearance of riffles and increased habitat heterogeneity.

#### DUPAGE COUNTY NPDES PERMIT # ILR400502

**Figure 7**. Qualitative Habitat Evaluation Index (QHEI) scores for the E. Branch DuPage River in 2007, 2011-12, and 2014 in relation to municipal WWTP discharges. Bars along the x-axis depict mainstem dams or weirs (black bars are dams that impede fish passage). The shaded region depicts the range of QHEI scores where habitat quality is marginal and limiting to aquatic life. QHEI scores less than 45 are typical of highly modified habitat.

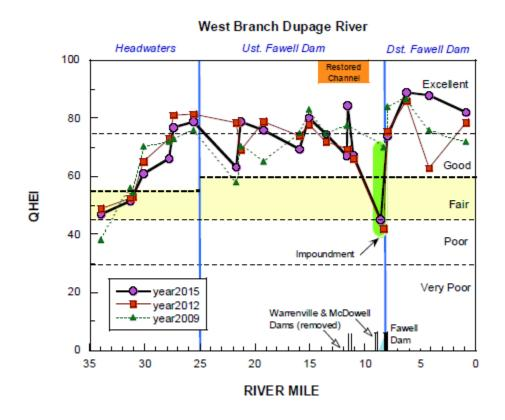


# West Branch DuPage River

Mainstem habitat quality in 2012 was good to excellent throughout most of its length and, with the exception of the extreme headwaters (upstream RM 30.1) and Fawell Dam pool (RM 8.3) (Figure 8).

#### DUPAGE COUNTY NPDES PERMIT # ILR400502

**Figure 8**. Qualitative Habitat Evaluation Index (QHEI) scores for the W. Branch DuPage River in 2009, 2012, and 2015. Bars along the x-axis depict mainstem dams or weirs (black bars are dams that impede fish passage). The shaded region depicts the range of QHEI scores where habitat quality is marginal and limiting to aquatic life. QHEI scores less than 45 are typical of highly modified habitat



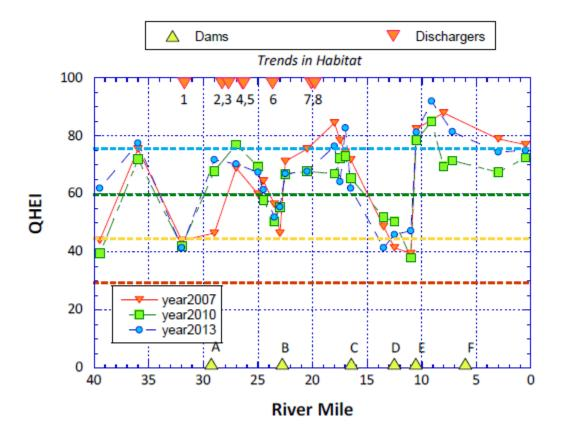
#### Salt Creek

In Salt Creek, the majority of the sites possessed the types and amounts of habitat features necessary to support aquatic life consistent with beneficial uses (Figure 49 a), with QHEI scores in the good and excellent range (Figure 9). Perhaps more telling, 19 of the sites possessed none of the attributes that characterized stream channels highly modified either directly or indirectly by anthropogenic modifications, and only one site, the most upstream site, possessed more than one highly modified attribute.

QHEI data from the 2016 Salt Creek bioassessment was not available at the time of the 2016-2017 MS4 Annual Report and will be included in the 2017-2018 MS4 Annual Report due on June 1, 2018.

#### DUPAGE COUNTY NPDES PERMIT # ILR400502

**Figure 9**. Qualitative Habitat Evaluation Index (QHEI) scores for Salt Creek in 2007, 2010 and 2013 in relation to municipal WWTP discharges. Triangles along the x-axis depict mainstem dams or weirs. The shaded region depicts the range of QHEI scores where habitat quality is marginal and limiting to aquatic life. QHEI scores less than 45 are typical of highly modified habitat.



#### **WATER QUALITY CHEMISTRY**

### Methodology

Water column and sediment samples are collected as part of the DRSCW bioassessment programs. The total number of sites sampled is detailed in Table 2. Total number of collected samples by watershed typical for a full assessment by watershed are given in Table 3. The number of samples collected at each site is largely a function of the sites drainage area with the frequency of sampling increasing as drainage size increases (Table 4). Organics sampling is a single sample done at a subset of sites. Sediment sampling is done at a subset of 66 sites using the same procedures as IEPA.

#### DUPAGE COUNTY NPDES PERMIT # ILR400502

The parameters sampled for are included in Table 6 and can be grouped into demand parameters, nutrients, demand, metals and organics. Locations of organic and sediment sites are shown on Figure 2. All sampling occurs between June and October of the sample year. The Standard Operating Procedure for water quality sampling can be found at <a href="http://drscw.org/wp/bioassessment/">http://drscw.org/wp/bioassessment/</a>.

Table 3. Total number of samples by watershed typical for a full assessment by watershed

Watershed	Approximate # Sites	Demand Samples	Nutrients Samples	Metals Samples	Organics Samples
Salt Creek	51	280	280	149	16
West Branch DR	44	218	218	110	18
East Branch DR	36	196	196	100	11

Table 4. Approximate distribution of sample numbers by drainage area across the monitoring area.

Drainage Area and site numbers	>100 sq mi (n=12)	>75 sq mi (n=25)	>38 sq mi (n=11)	>19 sq mi (n=11)	>8 sq mi (n=15)	>5 sq mi (n=24)	>2 sq mi (n= 46)
Mean # Samples demand /nutrients	12	9	6	6	4	4	2
Mean # Samples metals	6	6	4	4	2	2	0

Table 5. Water Quality and sediment Parameters sampled as part of the DRSCW Bioassessment Program.

Water Quality Parameters	Sediment Parameters
Demand Parameters	Sediment Metals
5 Day BOD	Arsenic
Chloride	Barium
Conductivity	Cadmium
Dissolved Oxygen	Chromium
pH	Copper
Temperature	Iron
Total Dissolved Solids	Lead
Total Suspended Solids	Manganese
	Nickel
Nutrients	Potassium
Ammonia	Silver
Nitrogen/Nitrate	Zinc
Nitrogen – Total Kjeldahl	
Phosphorus, Total	
	Sediment Organics
Metals	Organochlorine Pesticides
Cadmium	PCBS
Calcium	Percent Moisture
Copper	Semivolatile Organics
Iron	Volatile Organic Compounds
Lead	
Magnesium	
Zinc	
Organics - Water	
PCBS	
Pesticides	
Semivolatile Organics	
Volatile Organics	

#### DUPAGE COUNTY NPDES PERMIT # ILR400502

#### Results

The discussion presented below focuses on the constituents listed in the MS4 permit: total suspended solids, total nitrogen, total phosphorus, fecal coliform, chlorides, and oil and grease. Total nitrogen is presented as ammonia, nitrate, and total kjeldahl nitrogen (TKN). Prior to the 2016 sampling period, fecal coliform and oil and grease sampling was not conducted. Oil and grease sampling was added to the bioassessment sampling for Salt Creek in 2016. Fecal coliform and oil and grease sampling will be added to all future bioassessment sampling for the East Branch DuPage River (2019), West Branch DuPage River (2020), and Salt Creek (2021) ensuring that each watershed will be sampled for that parameter during the effective period of the ILR40 permit.

Detailed analysis and results for the other water quality constituents is located at http://drscw.org/wp/bioassessment/.

# East Branch DuPage River

East Branch mainstem flows are effluent dominated during the late summer-early fall months. As such, chemical water quality is highly influenced by the concentration and composition of chemical constituents in WWTP effluents (Figures 10-13). The results in 2014 were consistent with 2011 during low flow periods with respect to observing no exceedances of Illinois water quality criteria for regulated parameters (i.e. TSS, NH<sub>3</sub>-N).

# West Branch DuPage River

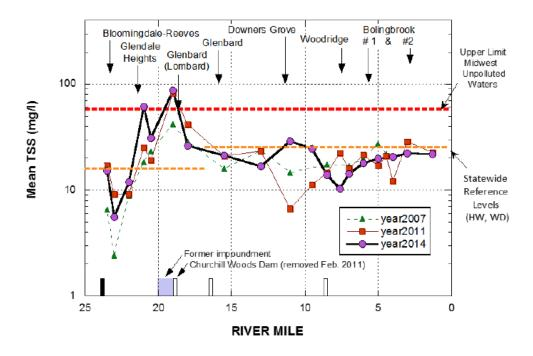
Stream flow in the West Branch DuPage River is effluent dominated during summer months. As such, its water quality is highly influenced by the concentrations and composition of chemical constituents in the effluent as well as runoff from the urban and developed land cover in the watershed. Water quality sampling in 2012 during the summer low-flow periods suggest that the quality of treated effluent, with respect to regulated parameters (i.e., cBOD5, TSS, NH3), was generally good. Effluents did not result directly in exceedances of water quality standards for these parameters. However, increasingly elevated nutrient levels and their attendant influence on mainstem D.O. regimes remain problematic.

#### Salt Creek

Salt Creek drains a highly urbanized landscape with a high population density. The increase in Pollutants associated with urbanized landscapes have been documented. Given the high population density in the watershed, treated municipal effluent comprises a significant fraction of the total flow in Salt Creek and strongly influences water quality, especially with respect to nitrogen and phosphorus. The results in 2013 were consistent with 2010.

Water chemistry data from the 2016 Salt Creek bioassessment was not available at the time of the 2016-2017 MS4 Annual Report and will be included in the 2017-2018 MS4 Annual Report due on June 1, 2018.

**Figure 10.** Concentrations of total suspended solids (top panel) and TKN (lower panel) from E. Branch DuPage River samples in 2007, 2011 and 2014 in relation to municipal WWTP discharges. Bars along the x-axis depict mainstem dams or weirs (black bars are dams that impede fish passage). Red dashed lines shows the upper limits of concentrations typical for relatively unpolluted waters for TSS (McNeeley et al. 1979). Orange dashed line in TSS plot is the Ohio reference threshold for headwater (HW) and wadeable (WD) streams. For TKN, the orange dashed line represents the IPS threshold (1.0 mg/l). IPS is a tool developed by the DRSCW and MBI.



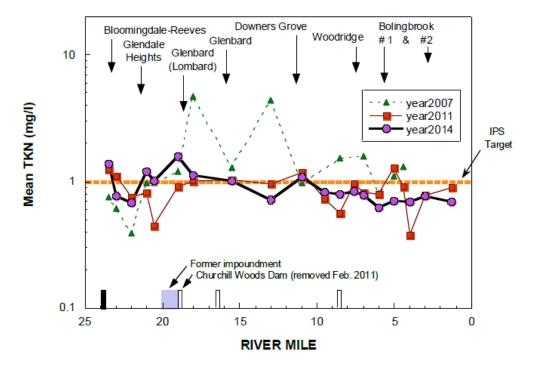
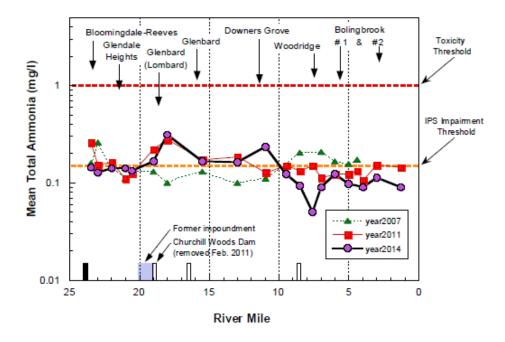
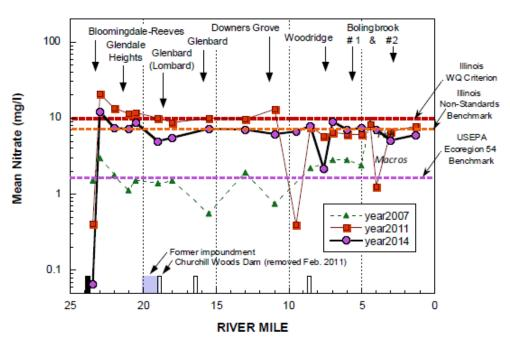


Figure 11. Concentrations of ammonia-N (top panel) and nitrate+nitrite-N (lower panel) from E. Branch DuPage River samples in 2007, 2011 and 2014 in relation to municipal WWTP discharges. Bars along the x-axis depict mainstem dams or weirs (only black bars for dams that impede fish passage). For ammonia-N, the red dashed line (1.0 mg/l) represents a threshold concentration beyond which acute toxicity is likely; the orange dashed line (0.15 mg/l) is correlated with impaired biota in the IPS study. For nitrate+nitrite-N, orange dashed lines represent target concentrations for ecoregion 54 (1.8 mg/l) and the Illinois EPA non-standard based criteria (7.8 mg/l). The red dashed line is the Illinois water quality criterion for public water supplies (10 mg/l).





**Figure 12.** Concentrations total phosphorus from E. Branch DuPage River samples in 2007, 2011 and 2014 in relation to municipal WWTP discharges. Bars along the x-axis depict mainstem dams or weirs (black bars are dams that impede fish passage). For phosphorus, orange dashed lines represent target concentrations for ecoregion 54 (0.07 mg/l) and the Illinois EPA non-standard based criterion (0.61 mg/l). The 1.0 mg/l dashed red line is the suggested effluent limit.

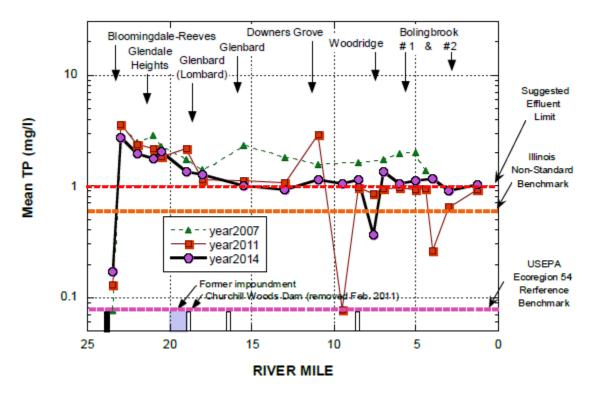


Figure 13. Chloride concentrations from the East Branch DuPage River in the summer of 2007, 2011 and 2014.

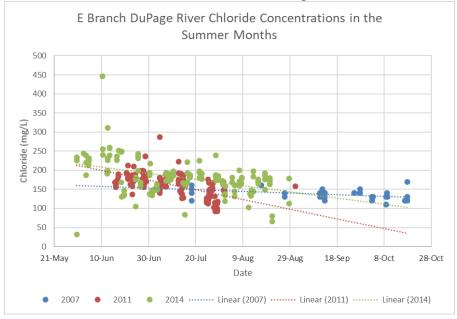
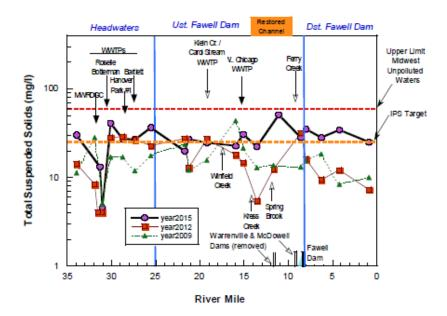
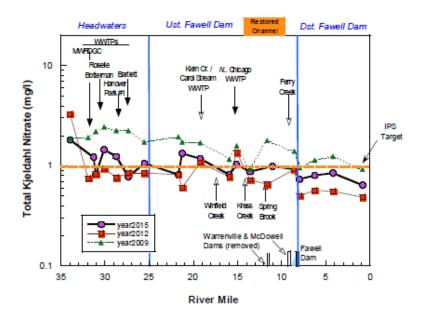
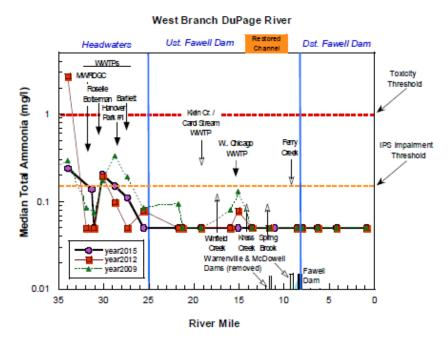


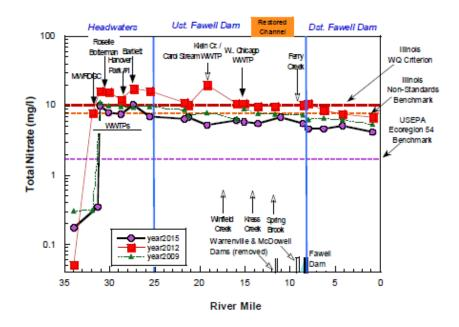
Figure 14. Concentrations of total suspended solids (top panel) and TKN (lower panel) from W. Branch DuPage River samples in 2008, 2012 and 2015 in relation to municipal WWTP discharges. Bars along the x-axis depict mainstem dams or weirs (black bars are dams that impede fish passage). Red dashed lines shows the upper limits of concentrations typical for relatively unpolluted waters for TSS (McNeeley et al. 1979). Orange dashed line in TSS plot is the Ohio reference threshold for headwater (HW) and wadeable (WD) streams. For TKN, the orange dashed line represents the IPS threshold (1.0 mg/l). IPS is a tool developed by the DRSCW and MBI.



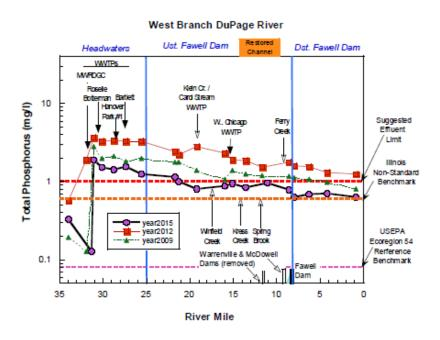


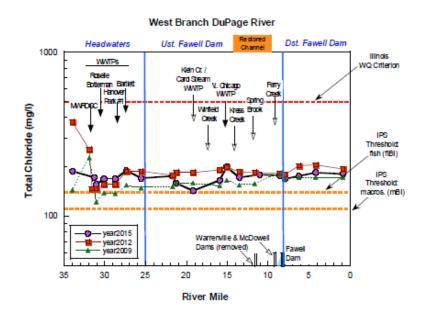
**Figure 15.** Concentrations of ammonia-N (top panel) and total nitrate (lower panel) from W. Branch DuPage River samples in 2008, 2012 and 2015 in relation to municipal WWTP discharges. Bars along the x-axis depict mainstem dams or weirs (only black bars for dams that impede fish passage). For ammonia-N, the red dashed line (1.0 mg/l) represents a threshold concentration beyond which acute toxicity is likely; the orange dashed line (0.15 mg/l) is correlated with impaired biota in the IPS study. For total nitrate, red line represents the Illinois Water Quality Criterion, orange dashed line represents the Illinois Non-Standards Benchmark, and purple line represents the US Ecoregion 54 Benchmark.



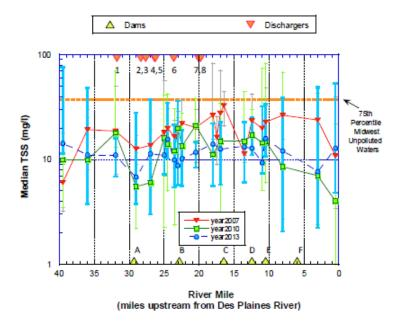


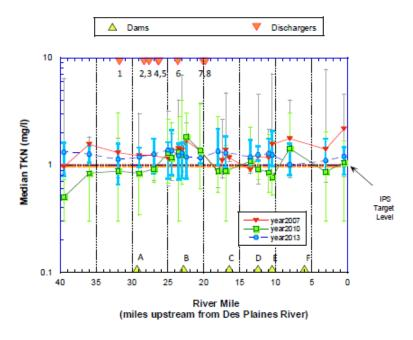
**Figure 16.** Concentrations total phosphorus (top panel) and chloride (lower panel) from W. Branch DuPage River samples in 2008, 2012 and 2015 in relation to municipal WWTP discharges. Bars along the x-axis depict mainstem dams or weirs (black bars are dams that impede fish passage). For phosphorus, orange dashed lines represent target concentrations for ecoregion 54 (0.07 mg/l) and the Illinois EPA non-standard based criterion (0.61 mg/l). The 1.0 mg/l dashed red line is the suggested effluent limit. For chloride, red dashed line represents the Illinois Water Quality Criterion (500 mg/L) and orange dashed lines represent the IPS threshold for fish and macroinvertebrates. IPS is a tool developed by the DRSCW and MBI.



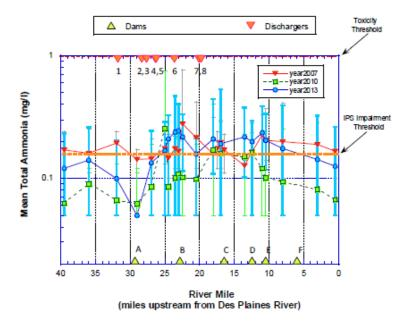


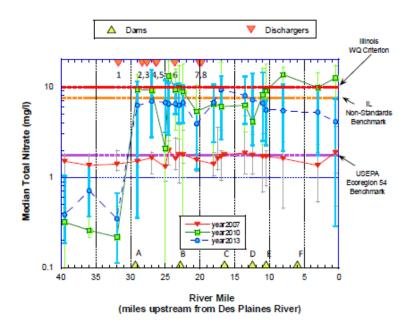
**Figure 17.** Concentrations of total suspended solids (top panel) and TKN (lower panel) from Salt Creek samples in 2007, 2010 and 2013 in relation to municipal WWTP discharges. Yellow triangles along the x-axis depict mainstem dams or weirs. Orange dashed lines shows the upper limits of concentrations typical for relatively unpolluted waters for TSS (McNeeley et al. 1979). Blue dashed line in TSS plot is the Ohio reference threshold for headwater (HW) and wadeable (WD) streams. For TKN, orange dashed line represents the IPS threshold (1.0 mg/l). IPS is a tool developed by the DRSCW and MBI.



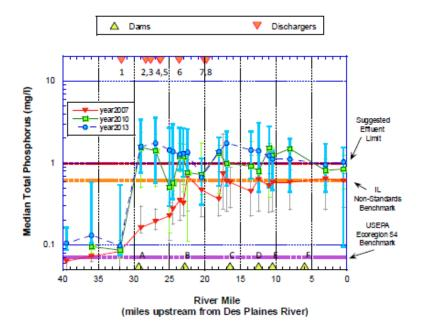


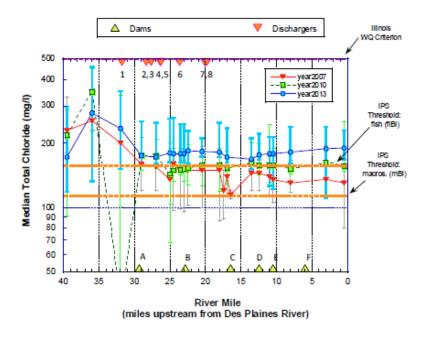
**Figure 18.** Concentrations of ammonia-N (top panel) and total nitrate (lower panel) from Salt Creek samples in 2007, 2010 and 2013 in relation to municipal WWTP discharges. Yellow triangles along the x-axis depict mainstem dams or weirs. For ammonia-N, the blue dashed line (1.0 mg/l) represents a threshold concentration beyond which acute toxicity is likely; the orange dashed line (0.15 mg/l) is correlated with impaired biota in the IPS study. For total nitrate, red line represents the Illinois Water Quality Criterion, orange dashed line represents the Illinois Non-Standards Benchmark, and purple line represents the US Ecoregion 54 Benchmark.





**Figure 19.** Concentrations total phosphorus (top panel) and chloride (lower panel) from Salt Creek samples in 2007, 2010, and 2013 in relation to municipal WWTP discharges. Yellow triangles along the x-axis depict mainstem dams or weirs. For phosphorus, purple dashed lines represent target concentrations for ecoregion 54 (0.07 mg/l) and orange dashed line represents the Illinois EPA non-standard based criterion (0.61 mg/l). The 1.0 mg/l dashed red line is the suggested effluent limit. For chloride, red dashed line represents the Illinois Water Quality Criterion (500 mg/L) and orange dashed lines represent the IPS threshold for fish and macroinvertebrates. IPS is a tool developed by the DRSCW and MBI.





#### DUPAGE COUNTY NPDES PERMIT # ILR400502

Sediment Chemistry Results
Detailed analysis and results for sediment chemistry is located at <a href="http://drscw.org/wp/bioassessment/">http://drscw.org/wp/bioassessment/</a>.

# DISSOLVED OXYGEN (DO) MONITORING

#### Background and Methodology

The Illinois Environmental Protection Agency (IEPA) report, Illinois 2004 Section 303(d) List, listed dissolved oxygen (DO) as a potential impairment in Salt Creek, and the East and West Branches of the DuPage River. The report suggested that the DO levels in selected reaches of these waterways might periodically fall to levels below those required by healthy aquatic communities.

All rivers and creeks in DuPage County are classified as General Use Waters. The present water quality standards for dissolved oxygen in General Use Waters is:

- 1. During the period of March through July
  - a. 5.0 mg/L at any time; and
  - b. 6.0 mg/L as a daily mean averaged over 7 days.
- 2. During the period of August through February,
  - a. 3.5 mg/L at any time;
  - b. 4.0 mg/L as a daily minimum averaged over 7 days; and
  - c. 5.5 mg/L as a daily mean averaged over 30 days.

Following listing on the 303 (d) list three TMDLs were prepared by the IEPA for Salt Creek and the East Branch of the DuPage River. In response to the TMDLs, the DRSCW committed to develop and manage a continuous long-term DO monitoring plan for the project area in order to assess the nature and extent of the DO impairment and to allow the design of remedial projects. The continuous DO data is also used to assess the impact of DO improvement projects such as the Churchill Woods and Oak Meadow dam removals.

Typically, the continuous DO monitoring project includes two to three (2-3) sites on the West Branch DuPage River, four to five (4-5) sites of the East Branch DuPage River, and three to four (3-4) sites on Salt Creek. The program began in 2006 and data has been collected each year since. Each site is equipped with a HydroLab DS 5X which collects data on DO, pH, conductivity and water temperature. Stations have a sample interval of one hour and collect data from June through to October (the seasonal period recognized as containing the lowest annual levels of stream DO). The continuous DO monitoring program functions under a quality assurance plan agreed on with the Illinois Environmental Protection Agency

(<a href="http://drscw.org/wp/dissolvedoxygen/">http://drscw.org/wp/dissolvedoxygen/</a>). Details on the site location are included in Table 1 and site locations are included on Map 5.

# DUPAGE COUNTY NPDES PERMIT # ILR400502

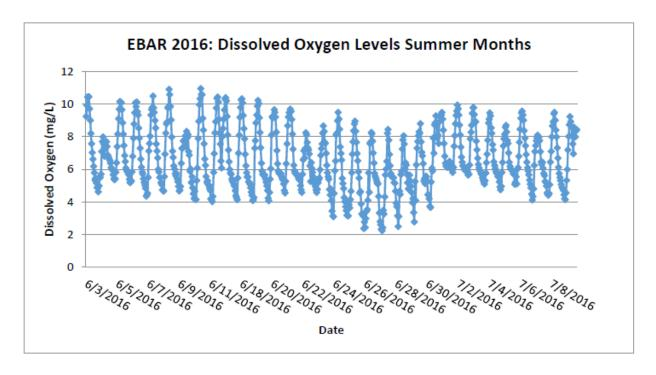
 Table 5.
 Continuous DO monitoring locations in the DRSCW watersheds

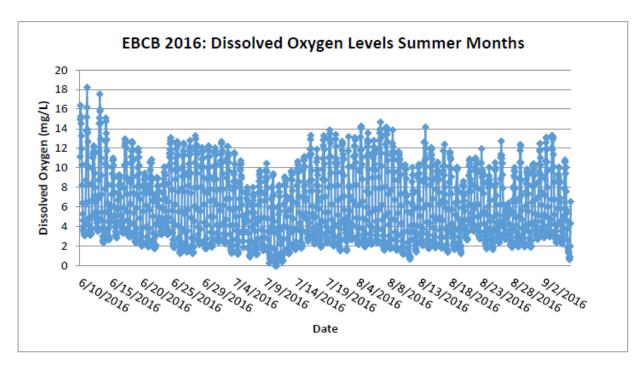
Site ID	Stream Name	River Mile	Latitude	Longitude	Location
WBAD	W. Br. DuPage R.	29.9	41.9750	-88.1386	Arlington Drive
WBBR	W. Br. DuPage R.	11.7	41.825268	-88.179456	Butterfield Road
WBWD	W. Br. DuPage R.	11.1	41.82027	-88.17212	Downstream of Warrenville Grove Dam
EBAR	E. Br. DuPage R.	23.0	41.935171	-88.05843	Army Trail Road
EBCB	E. Br. DuPage R.	18.8	41.88510	-88.04110	Former Churchill Woods pool (Crescent Blvd)
EBHL	E. Br. DuPage R.	14.0	41.82570	-88.05316	Hidden Lake Preserve
EBHR	E. Br. DuPage R.	8.5	41.76800	-88.07160	Upstream Hobson Rd
EBWL	E. Br. DuPage R.	4.0	41.71230	-88.09160	Downstream of 2nd mine discharge
SCOM			41.941279	-87.983363	Oak Meadows Golf Course upstream of former Dam
SCBR	Salt Creek	16.1	41.864686	-87.95073	Butterfield Road
SCFW	Salt Creek	11.1	41.825493	-87.93158	Fullersburg Woods upstream of Dam
SCYR	Salt Creek	10.6	41.820552	-87.92658	York Road

# Results

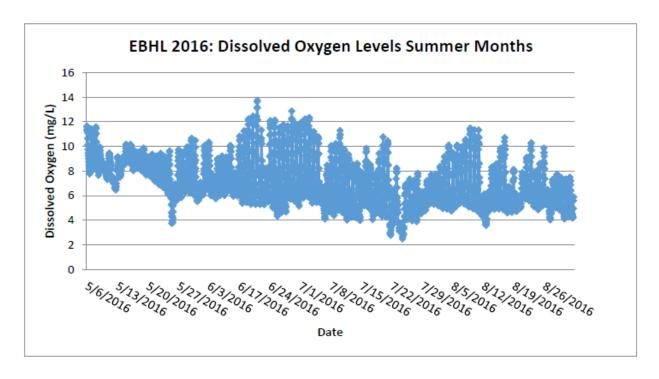
Results of the continuous DO monitoring conducted in the summer of 2016 is included in Figures 20-24.

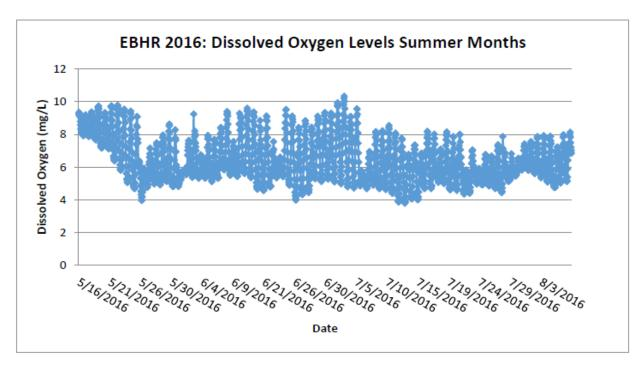
**Figure 20**. Dissolved Oxygen plots for East Branch DuPage River sites EBAR (top panel) and EBCB (lower panel).



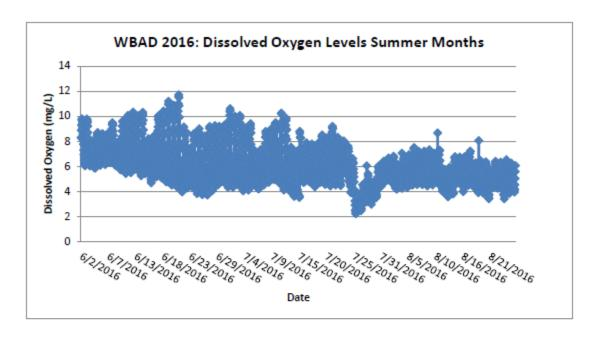


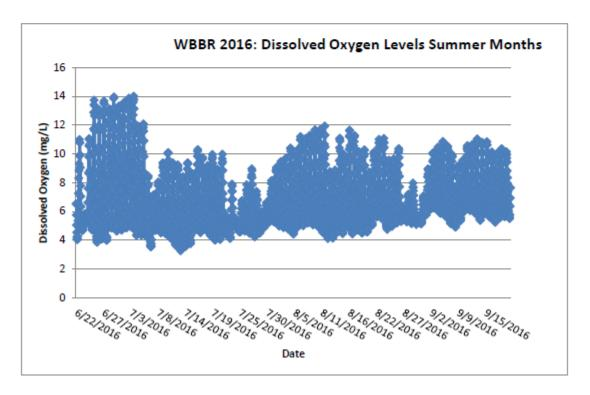
**Figure 21**. Dissolved Oxygen plots for East Branch DuPage River sites EBHL (top panel) and EBHR (lower panel).



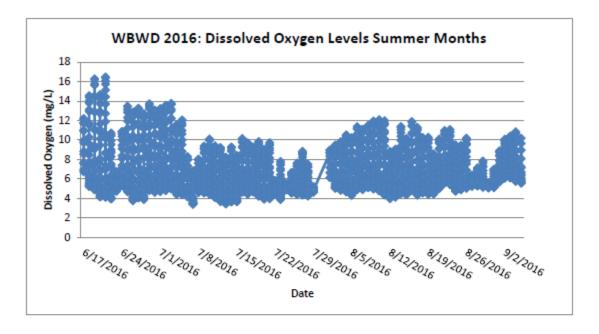


**Figure 22.** Dissolved Oxygen plots for West Branch DuPage River sites WBAD (top panel) and WBBR (lower panel).





**Figure 23.** Dissolved Oxygen plots for West Branch DuPage River sites WBWD (top panel) and WBMG (lower panel).



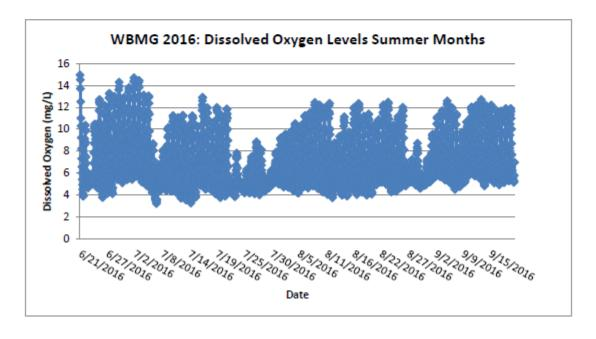
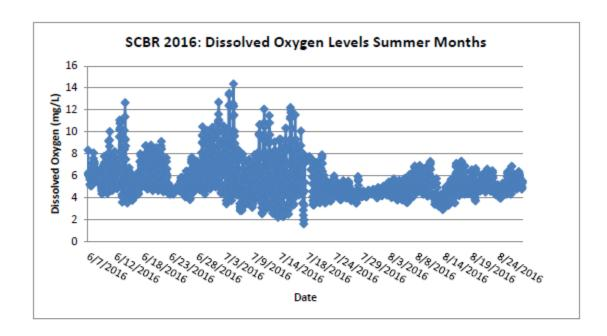
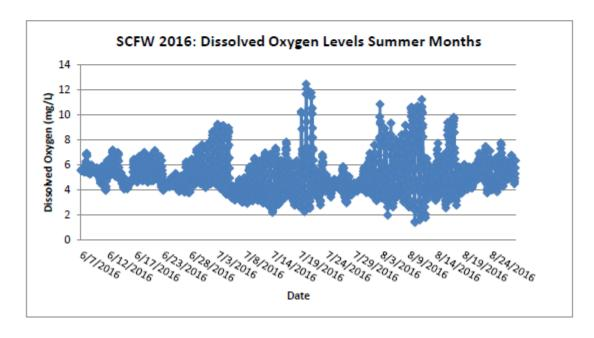


Figure 24. Dissolved Oxygen plots for Salt Creek sites SCBR (top panel) and SCFW (lower panel).





#### DUPAGE COUNTY NPDES PERMIT # ILR400502

#### **SECTION D**

# Proposed activities during the next reporting cycle:

As indicated previously in this report, DuPage County Stormwater provides many water quality services to municipalities and townships in order to comply with the NPDES permit No. ILR40. During the next reporting cycle, DuPage County plans to formalize this partnership by submitting an NOI for coverage under the ILR40 as co-permittees with the municipalities and townships within DuPage County. Intergovernmental agreements will be drafted which outline the responsibilities of each agency. It is our goal to eliminate redundancies and increase efficiency by providing one comprehensive report that covers the six minimum control measures for the entire County.

#### DUPAGE COUNTY NPDES PERMIT # ILR400502

### **SECTION E**

# Reliance on other government entities:

The forty-one cooperating permit holders listed in the cover letter rely on established DuPage County programs to satisfy some of the General NPDES Permit No. ILR40 obligations for the six minimum control measures; Public Education and Outreach, Public Participation/ Involvement, Illicit Discharge Detection and Elimination, Construction Site Runoff Control, Post-Construction Runoff Control, and Pollution Prevention/ Good Housekeeping.

# DUPAGE COUNTY NPDES PERMIT # ILR400502

# **SECTION F**

# **List of construction projects:**

Project Name	Disturbed Acres	County Entity Constructing Project	Date of NOI
West Branch Re-Meander	4	Stormwater Management	1/29/2015
Graue Mill Phase 3a	3.29	Stormwater Management	4/14/2016
CH 33 75th Street at Book Rd	7.6	Transportation	4/24/2017
Du-Comm Building Proposed Improvements	18.9	Facilities Management	3/24/2017